

# Gouginment Gazette

of

# WESTERN AUSTRALIA.

[Published by Authority at 3:30 p.m.]

[REGISTERED AT THE GENERAL POST OFFICE, PERTH, FOR TRANSMISSION BY POST AS A NEWSPAPER.]

No. 1.]

PERTH: FRIDAY, JANUARY 8.

**[1937.** 

The Native Administration Act, 1905-1936.

Prohibited Area.

#### PROCLAMATION

WESTERN AUSTRALIA, | Dy His Excellency Sir James Mitchell, | K.C.M.G., Lieutenant-Governor in and over the State of Western Australia over the State of Western Australia its Dependencies in the Commonwealth of Australia.

Ex. Co. No. 2496; Dept. of N.A. 448/36.

WHEREAS by Section 39 of "The Native Administration Act, 1905-1936," the Governor may by Proclamation, whenever in the interests of the natives he thinks fit, declare any Municipal District or Town, or any other place, to be an area in which it shall be unlawful for natives not in lawful employment to be or remain: Now, therefore I, the said Lieutenant-Governor, by and with the advice of the Executive Council, do hereby declare the Townsite of Beria to be an area in which it shall be unlawful for natives not in lawful employment to be or remain.

Given under my hand and the Public Seal of the said State, at Perth, this 31st day of December, 1936.

By His Excellency's Command,

W. H. KITSON, Chief Secretary.

GOD SAVE THE KING!!!

The Land Act, 1933.

PROCLAMATION (Resumption)

WESTERN AUSTRALIA, By His Excellency Sir James Mitchell,
TO WIT. JAMES MITCHELL.
Lieutenant-Governor.
[L.s.] Western Australia and its Dependencies in the Commonwealth of Australia.

Corr. No. 1108/36.

WHEREAS by Section 11 of "The Land Act, 1933," the Governor may resume, for any of the purposes specified in Section 29 of the said Act, any portion of land held as a Conditional Purchase Lease: And whereas it is

deemed expedient that the portion of Conditional Purchase Lease 17030/68 (Melbourne Locations 1749 and 2185), as described hereunder, should be resumed for one of the purposes specified in paragraph (f) of Section 29 of the said Act, that is to say, for School Site: Now, therefore I, Sir James Mitchell, Lieutenant-Governor as aforesaid, with the advice of the Executive Council, do by this my Proclamation resume portion of Conditional Purchase Lease 17030/68 for the purpose aforesaid

#### Schedule.

That portion of Melbourne Location 1749, being the area surveyed and shown on Lands and Surveys Diagram 58607 as Melbourne Location 3387, containing 3 acres. (Plan 64/80, D4.)

Given under my hand and the Public Scal of the said State, at Perth, this 31st day of December, 1936.

By His Excellency's Command,

(Sgd.) M. F. TROY, Minister for Lands.

GOD SAVE THE KING!!!

AT a meeting of the Executive Council held in the Executive Council Chamber, at Perth, this 31st day of December, 1936, the following Orders in Council were authorised to be issued:—

The Land Act, 1933.
ORDER IN COUNCIL.

Corr. No. 2973/13.

WHEREAS by Section 33 of "The Land Act, 1933," it is made lawful for the Governor to direct that any Reserve shall vest in and be held by any Municipality, Road Board, or other person or persons to be named in the order, in trust for the like or other public purposes to be specified in such order: And whereas it is deemed expedient that Class "A" Reserve No. 15513, at Denmark, should vest in and be held by the Denmark Road Board in trust for the purpose of Recreation and Show Ground: Now, therefore, His

Excellency the Lieutenant-Governor, by and with the advice and consent of the Executive Council, doth hereby direct that the before-mentioned Reserve shall vest in and be held by the Denmark Road Board in trust for the purpose aforesaid, subject nevertheless to the powers reserved to him by Section 37 of the said Act.

The Previous appointment of a Board under "The Parks and Reserves Act, 1895," to control this Reserve is hereby cancelled.

(Sgd.) L. E. SHAPCOTT,

Clerk of the Council.

The Land Act, 1933-1934. ORDER IN COUNCIL.

Corr. No. 2554/36.

WHEREAS by Section 33 of "The Land Act, 1933-1934," it is made lawful for the Governor to direct that any Reserve shall vest in and be held by any Municipality, Road Board, or other person or persons to be named in the order, in trust for the like or other public purposes to be specified in such order: And whereas it is deemed expedient that Reserve No. 21637, at Narrogin, should vest in and be held by Municipality of Narrogin in trust for the purpose of Park and Gardens: Now, therefore, His Excellency the Lieutenant-Governor, by and with the advice and consent of the Executive Council, doth hereby direct that the before-mentioned Reserve shall vest in and be held by Municipality of Narrogin in trust for the purpose aforesaid, subject nevertheless to the powers reserved to him by Section 37 of the said Act.

(Sgd.) L. E. SHAPCOTT, Clerk of the Council.

The Metropolitan Water Supply, Sewerage, and Drainage Act, 1909.

ORDER IN COUNCIL.

M.W.S. 1942/36.

WHEREAS by "The Metropolitan Water Supply, Sewerage, and Drainage Act, 1909," it is provided that, subject to the provisions of the Act, the Minister for Water Supply, Sewerage, and Drainage shall, with the approval of the Governor, have power to construct and extend water works, sewerage works, and stormwater drainage works: And whereas the preliminary requirements of the said Act have been complied with, and plans, sections, and estimates in respect of the works hereinafter mentioned have been submitted to and approved by the Governor in Council: Now, therefore, His Excellency the Lieutenant-Governor, with the advice and consent of the Executive Council, does hereby empower the Minister for Water Supply, Sewerage, and Drainage to undertake the construction of the following works under the said Act, namely:—

Metropolitan Sewerage, Maylands District, Reticulation Area No. 46, Perth:—9-inch, 6-inch, and 4-inch diameter pipe sewers, with manholes and all other apparatus connected therewith, between Charles street and

Seventh avenue and South crescent and Mephan street, as shown in green on Plan M.W.S.S. & D.D., W.A., No. 5823.

This Order in Council shall take effect from the 8th day of January, 1937.

L. E. SHAPCOTT, Clerk of the Executive Council.

The Metropolitan Water Supply, Sewerage, and Drainage Act, 1909.

ORDER IN COUNCIL.

M.W.S. 1931/36.

WHEREAS by "The Metropolitan Water Supply, Sewerage, and Drainage Act, 1909," it is provided that, subject to the provisions of the Act, the Minister for Water Supply, Sewerage, and Drainage shall, with the approval of the Governor, have power to construct and extend water works, sewerage works, and stormwater drainage works: And whereas the preliminary requirements of the said Act have been complied with, and plans, sections, and estimates in respect of the works hereinafter mentioned have been submitted to and approved by the Governor in Council: Now, therefore, His Excellency the Lieutenant-Governor, with the advice and consent of the Executive Council, does hereby enpower the Minister for Water Supply, Sewerage, and Drainage to undertake the construction of the following works under the said Act, namely:—

Metropolitan Sewerage, Cottesloe District, Reticulation Area No. 6A.—6-inch and 4-inch diameter reticulation sewers, with all manholes and other apparatus connected therewith, between Airlie street and Irvine street and between Stirling highway and View street, as shown in red on Plan M.W.S.S. & D.D., W.A., No. 5824.

This Order in Council shall take effect from the 8th day of January, 1937.

L. E. SHAPCOTT, Clerk of the Executive Council.

The Public Works Act, 1902-1933.

City of Perth—Sale of Land at Floreat Park no longer required for Public Road purposes.

ORDER IN COUNCIL.

P.W. 117/36; Ex. Co. No. 2512.

WHEREAS by Section 29 of "The Public Works Act, 1902-1933," it is made lawful for the Governor to cause to be sold by private contract any land held for a public work but no longer required for such public work: Now, therefore, His Excellency the Lieutenan'-Governor, acting by and with the advice and consent of the Executive Council and in exercise of the power conferred by the recited section aforesaid, doth hereby consent and authorise the sale by the City of Perth of the land coloured green on Plan P.W.D., W.A., 28287, such land not being now required for the purposes for which it was held, namely, Public Road.

L. E. SHAPCOTT, Clerk of the Council.

#### ORDER IN COUNCIL FOR THE WEEK ENDING 8TH JANUARY, 1937.

Department concerned (Name).	File No.	Under what Act.	Date.	Purport of Order.
Forests	1772/36	Forests Act, 1918	31-12-36	Excising Nelson Location 4442 (Plan 414C/40 D. 3 & 4) from State Forest No. 20; Canning Location 979 (Plans 1C/40 E. 4 and 341B/40 E. 1) from State Forest No. 22, and Nelson Location 7595 (Plan 439B/40 F1) from State Forest No. 30

Premier's Department, Perth, 30th December, 1936.

IT is hereby notified, for general information, that His Excellency the Lieutenant-Governor in Executive Council has approved of the Honourable W. H. Kitson acting as Minister for Child Welfare and the Honourable H. Millington as Minister for Labour, Employment, and Industrial Development during the absence in South Australia of the Honourable A. R. G. Hawke.

L. E. SHAPCOTT, Clerk of the Council.

Premier's Department, Perth, 4th January, 1937.

IT is hereby notified, for public information, that His Excellency the Lieutenant-Governor in Executive Council Excellency the Lieutenant-Governor in Executive Council has been pleased to reappoint, under Section 5 of "The Public Library, Museum, and Art Gallery of Western Australia Act, 1911," as from the 1st January, 1937, the Honourable Walter Dwyer, Ernest Herbert Barker, Esquire, and Alexander Hugh Panton, Esquire, M.L.A., to be Trustees of the Public Library, Museum, and Art Callery of Western Australia Gallery of Western Australia.

L. E. SHAPCOTT, Under Secretary Premier's Department.

#### JUSTICES OF THE PEACE.

Premier's Department, Perth, 7th January, 1937.

HIS Excellency the Lieutenant Governor in Council has been pleased to approve of the following appointments to the Commission of the Peace:

Edward Webster, Esquire, of Mount Barker, as a Justice of the Peace for the Plantagenet Magisterial District:

Ernest James Tomlin, Esquire, of Fremantle, as a Justice of the Peace for the Fremantle Magisterial Dis-

Charles Brown Manners, Esquire, of Kalgoorlie, as a Justice of the Peace for the East Coolgardie Magisterial

John Albert Knight, Esquire, of Gorge Rock, Corrigin, as a Justice of the Peace for the York Magisterial District;

Clive Montrose Piesse, Esquire, of Toodyay, as a Justice of the Peace for the Northam Magisterial District:

Francis James McGrath, Esquire, of Norseman, as a Justice of the Peace for the Dundas Magisterial Dis-

And to remove the name of Henry Luke Frederick Bader from the Commission of the Peace for the State of Western Australia.

L. E. SHAPCOTT, Under Secretary Premier's Department.

FARMERS' DEBTS ADJUSTMENT ACT, 1930-1934.

NOTICE is hereby given that the following Stay Orders have been issued in accordance with Section 7, Subsection 1, of "The Farmers' Debts Adjustment Act, 1930-1934," which reads as follows:—

A Stay Order shall direct that no action, execution, distress for rent, proceedings on default for breach of covenant under any mortgage or other security for money, or under an agreement for sale and purchase of land, or other process or proceed-ing, shall be commenced or proceeded with or put in force against the farmer or any of the farmer's assets, whether utilised in connection with or forming portion of the assets comprised in his farming business or not, during the operation of such Stay Order: Provided that, by leave of a Judge, any action may, notwithstanding the Stay Order, be instituted and/or carried on against the farmer, but not beyond judgment.

Granted under Section 11 (Writing down or suspension of Debts).

Farmer (Surname and Christian Names), Address, and Date of Order.

Graham, Mary Catherine, Kondinin, 31st December, 1936.

Pearce, Simon and Aubrey, Sunnyside Farm, Wagin, 31st December, 1936.

Brandis, Albert Cyril, Mukinbudin, 4th January, 1937. Challis, Percy Hugh, Kulja, 4th January, 1937. Clifford, Michael, "Cliffordville," Gillimanning, East Pingelly, 4th January, 1937.

Pringelry, 4th January, 1937.

Davis, Charlie Ernest, Dumbleyung, 4th January, 1937.

Vickers, Harold Richard Martin, Lake Carmody, via Hyden, 4th January, 1937.

Birtley, Harry, Beacon, 5th January, 1937.

Farrell, Juanita Constance, Wubin, 5th January, 1937.

Payne, Alfred, Bowgada, 5th January, 1937.

Price, Arthur Andrew, Boddalin, 5th January, 1937.

All claims against these farmers to be forwarded to the Director, Temple Court, William street, Perth.

W. A. WHITE, Director.

FARMERS' DEBTS ADJUSTMENT ACT, 1930-1934.

NOTICE is hereby given that adjustments under Section 11 of the Act of the undermentioned farmers have Counsel, Philip Walter, Buntine; Smith, Geo. Henry, South Kumminin; Borden, Morris, Latham; Dreger, Ernest Michael, Koolanooka; Connor, Thos (junior), Wilgoyne, via Lake Brown; Alexander, Lewis Melville Ernetton, Connor, C goyne, via Lake Brown; Alexander, Lewis Melville Ernest and Lionel Lord Cyril, Cleary; Archer, Alfred Lionel, Narrikup; Barbary, Horace, and Norris, Arthur, Moorine Rock; Stephens, John Thomas, Yanoning Rock; Rowley, Frederick John Walton and Winifred Doris, Tardun; Johnson, Rosina Henrietta, Nungarin; Peters, Eliza Jane, Wyalkatchem; Duckworth, Mary Alice, Lake Grace; McDonald, Leonard, Gutha; Williams, Harold, Mukinbudin; Singh, Kevor and Spoon, Quairading; O'Mahony, John Joseph and Bernard, Kwolyin; Robson, John Robert. Datatine: Southall. Percy Horton. Gnarm-John Robert, Datatine; Southall, Percy Horton, Gnarming; Touchell, Thomas John, Billaricay; Webb, Albert ing; Touchell, Thomas John, Billaricay; Webb, Albert Frederick Jas., Yanoning Rock; Herbert, Gustavus H., Nungarin; Barber, Albert L. A., Yealering; Melville, Edward Chas., Wonnerup; Bowran, Robert, Carnamah; Joynes, Mary Ann, Roadside Mail, Dowerin; Manton, Arthur King, Lake Grace; Quartermaine, Ernest, Nyabing; Payne, Thomas John, Hyden; Pelham, Harry H., Lake Grace; Radcliffe, Monica, Nungarin; O'Leary, Daniel J., Daniel F., and Patrick G., Walgoolan; Higgins, William E., Cranbrook; Knapp, Robert, Ballidu; Hicks, Charles T., Lake Brown; Comerford, James, Lake Brown; Devlin, Thomas, Salmon Gums; Carrie, Williamina L., Lake Pingrup; Bradshaw, M. W., F. R., G. H. (trading as Bradshaw Bros.), Tambellup; Bone, George B, Mullewa; Lamzed, William H., Boddalin; McKinnon, Lock, Dulyalbin; Jones, Edward, Burges Siding, via York; Bignell, Walter Herbert, Merredin; de Bruyn, John and S. E. H. (trading as de Bruyn & Co.), Muntadgin; Harris, William Valentine, Manmanning; Ormston, Alfred, South Burracoppin; Nobili, Renzo, Koorda. Renzo, Koorda.

W. A. WHITE, Director.

31st December, 1936.

FARMERS' DEBTS ADJUSTMENT ACT, 1930-1934.

NOTICE is hereby given that the followings farmers now operating under the Act have made application under Section 11 of the Act for the writing down or suspension of their debts:—Murphy, Albert Henry, Moorine Rock; Ridge, Albert Coomber, Morawa.

All claims against these farmers to be forwarded to the Director, Temple Court, William street, Perth.

W. A. WHITE, Director.

#### THE AUDIT ACT, 1904.

The Treasury, Perth, 5th January, 1937. Treasury No. 43/35. IT is hereby published, for general information, that Mr. J. L. Wallace has been appointed Receiver of Revenue for the Lands Department, at Bruce Rock, for a period of seven months from the 4th January, 1937.

Treasury No. 43/35. IT is hereby published, for general information, that Mr. I. Schenberg has been appointed Receiver of Revenue for the Lands Department, at Northam, for a period of two weeks from the 4th January, 1937. Treasury No. 183/34. IT is hereby published, for general information, that Mr. J. L. Wallace has been appointed Receiver of Revenue for the Agricultural Bank, at Bruce Rock, in place of Mr. W. H. Hood.

Treasury No. 426/35. IT is hereby published, for general information, that Mr. B. Whitely has been appointed Receiver of Revenue for the Registrar General's Office for the period 29th December, 1936, to the 14th January, 1937.

> A. BERKELEY, Under Treasurer.

Office of Public Service Commissioner, Perth, 7th January, 1937.

HIS Excellency the Lieutenant-Governor in Executive Council has approved of the following appointments:—

Ex. Co. 2391; P.S.C. 439/36.—J. O'Donnell, Assistant Divisional Forests Officer, Forests Department, to be Fire Control Officer, as from 1st December, 1936;

Ex. Co. 2489; P.S.C. 480/35.—Olive Marie Payne, under Section 28 of the Public Service Act, to be Junior Typist, Harbour and Lights Department, Chief Secretary's Department, as from 25th May, 1936;

Ex. Co. 2489; P.S.C. 486/34—Laurence Munro Huggins, under Section 28 of the Public Service Act, to be Junior Clerk, Lands and Surveys Department, as from 1st May, 1936;

Ex. Co. 2125; P.S.C. 335/36.—R. E. B. George, Draftsman, Lands and Surveys Department, to a similar position in the Land Titles Office, Crown Law Department, as from 19th October, 1936;

Ex. Co. 2195.—J. Hutchinson, Junior Clerk, Architectural Branch, Public Works Department, to be Clerk, as from 1st December, 1936;

Ex. Co. 2195.—R. M. Sharpe, Clerk, Records Branch. Public Works Department, to the Unattached Staff, as from 1st November, 1936.

GEO. W. SIMPSON, Public Service Commissioner.

#### VACANCIES IN THE PUBLIC SERVICE.

Departme	nt.	Position.	Salary.	Date Returnable	
Crown Law Do Public Works Crown Law Chief Secretary's Treasury Child Welfare		 Clerk, Electoral Branch (Item 1304) do. do. (Item 1308) Clerk, Accounts Branch (Item 944) Clerk, Northam (Item 1307) Clerk, Registrar General's Office (Item 737) Clerk, Government Stores Branch (Item 125) Inspectress (Item 685)	£260—£306 £185—£270 £230—£282 £185—£270 £245—£294 £294—£330 £230—£270	1937. 9th January. do. do. do. January. do. do. do. do.	

Applications are called under Section 38 of "The Public Service Act, 1904," and are to be addressed to the Public Service Commissioner, and should be made on the prescribed form, obtainable from the offices of the various Pernament Heads of Departments.

GEO. W. SIMPSON, Public Service Commissioner

### Crown Law Department, Perth, 7th January, 1937.

HIS Excellency the Lieutenant-Governor in Executive Council has approved of the appointment of Constable J. F. Bond as Clerk of the Local Court and Clerk to Magistrates, Hall's Creek, vice Constable R. V. Sholl, transferred.

THE Hon. Minister for Justice has approved of the undermentioned appointments:—

Constable A. F. Anderson as Bailiff of the Dalwalliau Local Court during the absence on leave of Constable S. J. Tully.

Constable A. B. Melrose as Bailiff of the Wyalkatchem Local Court, vice Constable E. J. Pollett, transferred.

#### WILUNA LOCAL COURT.

THE Hon. Minister for Justice has, acting under the powers conferred upon him by Section 10 of "The Local Courts Act, 1904-1931," appointed the first Friday and the Friday following the third Wednesday in every month, except June, September, and October; the first Friday and the fourth Friday in the months of June and September, and the second Friday and the Friday following the third Wednesday in October as the days for sittings of the Wilna Local Court in lieu of the days previously appointed, to come into operation on 1st January, 1937.

H. R. GORDON, Under Secretary for Law.

# APPOINTMENT.

Chief Secretary's Office, Perth, 6th January, 1937.

C.S.O. 71/35; Ex. Co. No. 2494. HIS Excellency the Lieutenant-Governor in Council has been pleased to approve of the promotion of John Henry Maguire, Probationary Warder, to the rank of Warder, Fremantle Prison, at a salary of £3 16s. 7d. per week, with quarters, from the 6th December, 1936.

> F. J. HUELIN, Under Secretary and Comptroller General of Prisons.

#### THE HEALTH ACT, 1911-35.

### Appointment.

THE following appointment made by the undermentioned Local Health Authority is hereby approved:—
Merredin Road Board:—Frederic Sydney Senior to be Health Inspector as from the 1st January, 1937.

EVERITT ATKINSON, ('ommissioner of Public Health.

# CHILD WELFARE DEPARTMENT.

C.W.D. 1479/22; Ex. Co. 2493. HIS Excellency the Lieutenant-Governor in Council has been pleased to appoint Frederick William Warman as Acting Secretary Child Welfare Department as from 21/12/36, during the absence of the Secretary on annual leave.

(Sgd.) A. R. G. HAWKE, Minister for Child Welfare. LIST OF MARINE COLLECTORS' LICENSES AND BADGES FOR THE QUARTER ENDING 31st DECEMBER, 1936.

No.	Issued to:	Address.		Date Issued.	Badge No
12093 12094 12097 12098 12256 12260 12092 12259 12252 12258 12261	Belich, Mate	 3 Church street, West Perth 84 Hannan street, Kalgoorlie 225 Loftus street, Leederville York	 	2-10-36 2-10-36 28-10-36 6-11-36 4-12-36 15-12-36 2-10-36 9-12-36 17-9-36 4-12-36 18-12-36	408 409 412 413 420 424 407 423 416 422 425
$12251 \\ 12253 \\ 12096 \\ 12099 \\ 12257 \\ 12095 \\ 12254 \\ 12255$	Russell, Hughie  Rees, Harold Martin  Schmidt, Leo Lucas  Tnokovitch, Spiro T  Turkington, Wm. Geo  Whyte, Spencer  Hayes, Herbert J  Hill, Clement Edward	 Roe street, Perth	 	$\begin{array}{c} 13-11-36\\ 17-11-36\\ 24-10-36\\ 13-11-36\\ 4-12-36\\ 13-10-36\\ 17-11-36\\ 18-11-36\\ \end{array}$	415 417 411 414 421 410 418 419

D. HUNTER. Commissioner of Police.

#### THE BULK HANDLING ACT, 1935.

Amendment of Regulation.

Department of Lands and Surveys 156/36.Perth, 6th January, 1937.

IT is hereby notified that His Excellency the Lieutenant-Governor in Executive Council has been pleased to amend Regulation No. 2 of the Regulations under the above Act, published in the Government Gazette of the 31st January, 1936, by striking out the words: "Ship ping charge—9½d. per ton," and substituting the following:—"Shipping charge for the 1935-36 wheat season—1s. 3d. per ton."

G. L. NEEDHAM, Under Secretary for Lands.

#### RESERVES.

Department of Lands and Surveys. Perth, 5th January, 1937.

HIS Excellency the Lieutenant-Governor in Executive Council has been pleased to set apart as Public Reserves the lands described in the Schedules below for the purposes therein set forth:-

MUKINBUDIN.—No. 21635 (Bush Nursing Trust). -Lot No. 62. (1r.) (Plan Mukinbudin Townsite.) 521/36.

BIG BELL,-No. 21636 (Public Hall and Road Board Office Site).—Lots Nos. 129 and 130. (1r. 39.1p.) (Plan Big Bell Townsite.) Reserve 21559 (Excepted from Sale) is hereby reduced.

2554/36

2554/30.

NARROGIN.—No. 21637 (Park and Gardens).—Lots
Nos. 135, 137, 138, 139, 729, 732, 733, 734, 735, and
736. (7a. 3r. 5p.) (Plan Narrogin, Sheet 1.) Reserve
20424 (Drainage) is hereby cancelled.

1108/36

MELBOURNE.—No. 21638 (School Site).—Location No. 3387. (3a.) (Diagram 58607; Plan 64/80, D4.)

G. L. NEEDHAM, Under Secretary for Lands.

# CLASSIFICATION OF SUBURBAN LAND.

Department of Lands and Surveys Corres. No. 2219/36. Perth, 5th January, 1937. HIS Excellency the Lieutenant-Governor in Executive Council has been pleased to approve, under Section 10 of "The Land Act, 1933-1934," of Murray Location 1005 being set apart as "Suburban" land.

> G. L. NEEDHAM, Under Secretary for Lands.

THE CEMETERIES ACT, 1897.

Appointment of Trustee-Kalgoorlie Cemetery.

Department of Lands and Surveys, Perth, 5th January, 1937.

Corres. No. 5246/96, Vol. 3. HIS Excellency the Lieutenant-Governor in Executiva Council has been pleased to appoint, under the previsions of the above Act, the Reverend John Custerso Tebbit as a Trustee of the Kalgoorlie Public Cemetery vice the Reverend Albert Edward Jones, who has lot the District.

> G. L. NEEDHAM, Under Secretary for Lands.

BUSH FIRES ACT, 1902, AND AMENDMENTS. Suspension of Prohibited Periods over Railway Reserva

Department of Lands and Surveys. Perth, 5th January, 1937. 2287/32.

IT is hereby notified that His Excellency the Lieutenant-Governor in Executive Council has been pleased to suspend the operations of all declarations under the above Act prohibiting the burning of the bush, so far as such declarations extend to the Railway Reserves in the Road Districts set out in the Schedule hereunder, for the periods therein stated:-

Road Board District and Period of Suspension. Bunbury—from 24/12/36 to 3/2/37. Capel—from 7/1/37 to 17/2/37. Dalwallinu—from 20/12/36 to 30/1/37. Esperance—from 20/12/36 to 30/1/37. Murray—from 27/12/36 to 6/2/37.

> G. L. NEEDHAM, Under Secretary for Lands.

THE BUSH FIRES ACT, 1902.

Alteration of Prohibited Periods in certain Road Districts.

> Department of Lands and Surveys, Perth, 8th January, 1937.

Corr. 2287/32.

IT is hereby notified that His Excellency the Lieutenant-Governor in Executive Council has been pleased to approve, under the above Act, of the periods during which it shall be unlawful to set fire to the bush in the undermentioned Road Districts being altered from those previously published to the following:-

Goomalling Road District (North Ward)—1st November, 1936, to 1st February, 1937 (inclusive).

Gingin Road District-All that portion of the District lying within three miles of the coast line:-15th November, 1936, to 15th January, 1937 (inclusive); Balance of District:—15th November, 1936, to 15th

February, 1937 (inclusive).

Harvey Road District:—1st December, 1936, to 15th March, 1937 (inclusive).

G. L. NEEDHAM, Under Secretary for Lands.

#### GERALDTON LAND AGENCY.

Tenders for Leasing portion of Geraldton State Forest Reserve for the purpose of a Market Garden.

Section 117 of "The Land Act, 1933-1934."

Department of Lands and Surveys,

Perth, 22nd December, 1936. Corr. 3222/06.

TENDERS for the leasing of the land comprised within portion of Geraldton State Forest Reserve (situated within the Geraldton Townsite) and described in Schedule hereunder, and containing about 27 acres, are

The above land will be available for leasing under Section 117 of "The Land Act, 1933-1934," for a term of five (5) years.

Tenders for the above, accompanied by one year's rent (the minimum amount being fixed at the rate of seven pounds (£7) per annum), indorsed "Tender for portion of Geraldton State Forest Reserve," shown on Public Plan Geraldton Sheet 1, and addressed "Under Secretary for Lands," must be lodged at the Lands Office, Geraldton, on or before Wednesday, 13th January, 1937.

All tenders lodged on or before that date will be treated as having been received on that date.

The highest or any tender will not necessarily be excepted. (Plan Geraldton, Sheet 1.) accepted.

> G. L. NEEDHAM, Under Secretary for Lands.

#### Schedule.

That portion of Geraldton State Forest situated west of Rowe street and south of Bayly street.

#### LOTS OPEN FOR SALE.

Department of Lands and Surveys, Perth, 5th January, 1937.

IT is hereby notified, for general information, that the undermentioned lots are now open for sale under the conditions specified, by public auction, as provided by "The Land Act, 1933-1934," at the following upset

Applications to be lodged at Kalgoorlie. 1264/03.—COOLGARDIE, Town, 302 and 303 (1r. each), £10 each. Reserve 3056 (Water Supply, Goldfields Water Scheme) is hereby cancelled.

Applications to be lodged at Northam.

1144/03.—BEECHINA, Suburban for Cultivation, 25 (19a. 1r. 36p.), £20.

1240/34.-MEENAAR, Town, 68 (1a.), £5. Subject to payments for improvements to the value of £100 in the following manner:—(a) One-third on the fall of the hammer; (b) balance payable in eight (8) quarterly instalments bearing interest at 5 per cent. per annum with quarterly adjustments thereof.

Plans showing the arrangement of the lots referred to are now obtainable at this office and the offices of the various Government Land Agents.

> G. L. NEEDHAM, Under Secretary for Lands.

#### GOVERNMENT LAND SALES.

THE undermentioned allotments of land will be offered for sale at Public Auction on the dates and at the places specified below, under the provisions of "The Land Act, 1933-1934," and its Regulations:—

#### BUNBURY.

13th January, 1937, at 3.30 p.m., at the District Lands

‡Capel—Town 80, 82, 84, 1a. 0r. 1p. each, £5 each.

#### BUSSELTON.

13th January, 1937, at 3 p.m., at the Agricultural

‡Margaret River-Town 23, 24, 1r. each, £10 each.

#### GERALDTON.

13th January, 1937, at 3.15 p.m., at the District Lands Office-

‡Howatharra—Town 111, 1r. 20p., £10.

#### SOUTHERN CROSS.

13th January, 1937, at 3 p.m., at the District Lands Office-

Marvel Loch-Town 70, 1r., £10.

Southern Cross-Town 378, 468, 1r. each, £12 each; 475, 1r., £15.

#### NORTHAM.

14th January, 1937, at 11.30 a.m., at the District Lands Office-

#Beechina—\*21, 4a. 0r. 8p., £10; 6, 2a. 3r. 13p., £10. #Cadoux—\*38, 4a. 3r. 23p., £10. #Kalannie—Town 13, 1r., £20.

#### KALGOORLIE.

19th January, 1937, at 2 p.m., at the Districts Lands Office

der—Town (Johnston street) 817, 1r., £10; (Millen street) 2572, 1r., £10. †Boulder-

Gudarra-Town 223, 1r., £12 10s.

Kalgoorlie—Town (Lyall street) 3146, 3147, 3148, 3149, 3150, 3151, 32p. each, £25 each; (Boulder road) §1408R, 1r. 9p., £85.

†Kalgoorlie—Town (Robert street) 1225, 1r. 4p., £12 10s.; (Forrest street) 264R, 1r., £10; (Lewis street) 1008R, 1r., £15.

Comet Vale—Town ||139, 1r., £10.

#### MT. MAGNET.

20th January, 1937, at 2 p.m., at the Mining Registrar's

Mt. Magnet-Town 148, 36p., £10.

### NORSEMAN.

20th January, 1937, at 11 a.m., at the Police Station -Norseman—Town 301, 236, 1r. each, £15 each; 395, 1r., £12; 396, 1r., £10.

†Norseman—Town 1001, 1014, 1023, 1r. each, £12 10s. each; 1029, 39.1p., £12 10s.

#### YOUANMI.

20th January, 1937, at 11 a.m., at the Police Station-Youanmi-Town 359, 355, 1r. each, £12 10s. each. †Youanmi-Town 197, 1r., £25.

\*Suburban for cultivation.

tSold subject to the conditions that the lessee shall not carry on, or suffer or permit to be carried on, on this lot any trade or business whatsoever without the consent in writing of the Minister for Lands being first obtained; and, further, the conditions under which this lot is made available shall not entitle the lessee now, or at any future time, to the right to convert same to fee simple.

The provision of Clause 22 of the Regulations for the sale or leasing of Town and Suburban lands at auction shall not apply at the sale of these lots.

Subject to payment for improvements if purchased by other than the owner thereof.

||Subject to payment for improvements.

All improvements on the land offered for sale are the property of the Crown, and shall be paid for as the Minister may direct, whose valuation shall be final and binding on the purchaser.

Plans and further particulars of these sales may be obtained at this office. Land sold to a depth of 200 feet below the natural surface, except in mining districts, where it is granted to a depth of 40 feet or 20 feet only.

> G. L. NEEDHAM, Under Secretary for Lands.

#### FORFEITHRES.

THE undermentioned Leases have been cancelled under Section 32 of "The Land Act, 1898," and/or Section 23 of "The Land Act, 1933-1934," for non-payment of rent or other reasons:

Name, Lease No., District, Reason, Corres. No., Plan. Boulton, J. L.; 55/1042; Roe 1109; abandoned; 3186/28; 374·375/80.

Boulton, J. L.; 74/242; Roe 1380; abandoned; 3700/28; 375/80.

Boulton, J. L.; 68/3983; Roe 1110; abandoned; 1417/33; 375/80, E & F1.

Boulton, J. L.; 347/934; Roe 1108; abandoned; 52/36; 375/80, E & F1.

Clarke, Wilhelmina; 3117/902; Wiluna 574; non-compliance with conditions; 383/33; Wiluna.

Douglas, William; 3117/1170; Norseman 1003; £0 10s. 0d.; 282/35; Norseman.

McKay, Ralph, Oscar, V. R., and Gladys; 68/2850; Ningham 2577, 1228; £30 11s. 9d.; 690/27; 65/80, D2 & 3. Name, Lease No., District, Reason, Corres. No., Plan.

D2 & 3.

D2 & 3.

McKay, Oscar; 68/1274; Ninghan 2575; £37 14s. 8d.; 5062/26; 65/80, D2.

McKay, V. R.; 22931/68; Ninghan 2576; £89 9s. 1d.; 5063/26; 65/80, D2.

McKay, Ralph; 20747/68; Ninghan 1224, 1225, 1226, 1227; £89 9s. 4d.; 3146/26; 65/80, D2.

Schullerman, Johann; 3117/1614; Norseman 908; noncompliance with conditions; 2198/34; Norseman.

Shore, C. H.; 68/1801; Avon 20535, 20536; £25 9s. 1d.; 1906/29; 26C/40, F4.

Slattery, Robert: 3117/1502; Yonanni 361; abandoned:

Slattery, Robert; 3117/1502; Youanmi 361; abandoned; 414/36; Youanmi.

G. L. NEEDHAM. Under Secretary for Lands.

### LAND OPEN FOR PASTORAL LEASING Under Part VI. of "The Land Act, 1933-34."

IT is hereby notified that the land described hereunder will be available for general selection under Part VI. of "The Land Act, 1933-34," on and after the date specified:

### WEDNESDAY, 27th JANUARY, 1937.

#### KALGOORLIE LAND AGENCY.

Eastern Division.

Hampton and Gnalbain Districts (about four miles South of Boulder).

Corres. 2550/34. (Plan 49/80.) That area of unsurveyed land, containing about 20,000 acres; being R. A. Evans' forfeited Pastoral Lease No. 395/472.

#### WEDNESDAY, 10th FEBRUARY, 1937.

PERTH LAND AGENCY.

Kimberley Division.

Yurabi District (about 40 miles south of Fitzroy Crossing).

Corres. 1566/35. (Plans 129/300 and 15/800.)

That area of unsurveyed land, containing about 194,988 acres; being C. A. Lamb's forfeited Pastoral Lease No. 396/543.

G. L. NEEDHAM, Under Secretary for Lands.

### LAND OPEN FOR SELECTION.

IT is hereby notified, for general information, that the areas scheduled hereunder are available for selection under Part V. of "The Land Act, 1933-34," and the Regulations appertaining thereto, subject to the provisions of the said Act.

Applications must be lodged at the Land Agency Office as specified bereunder not later than the date specified, but may be lodged before such date if sc desired.

All applications lodged on or before such date will be treated as having been received on the closing day, and if there are more applicants than one for any block, the application to be granted will be determined by the Land Board. Should any lands remain unselected such will continue available until applied for or otherwise dealt with.

If a Land Board sitting becomes necessary, the applicants for the blocks will be duly notified of the date, time and place of the meeting of the Board, and there shall be an interval of at least three days between the closing date and the sitting of the Board.

If an applicant wishes to appear before the Land Board in person he may apply to the Head Office or to the Clerk in Charge of any of the District or Branch Land Offices for a certificate to the Railway Department which, on presentation at the nearest Railway Station, will entitle him to a Return Ticket, at Excursion Rates, to the place where the Board will sit, available for seven days from the date of issue.

The selector of a Homestead Farm from any location must take the balance thereof, if any, under Conditional Purchase.

All marketable timber, including sandalwood and mallet, is reserved to the Crown, subject to the provisions of Clause 18 of the Regulations.

#### SCHEDULE.

#### NOW OPEN.

PERTH LAND AGENCY.

Fitzgerald District (about six miles east of Salmon Gums).

Corr. No. 6784/26. (Plan 392/80, C & D 2 & 3.)
Locations 517, 891, 519, and 793, containing 2,130a.
3r. 6p., at 6s. 6d. per acre. classifications pages 42 and
44 of File 1096/22; subject to existing Agricultural
Bank and Iudustries Assistance Board indebtedness;
being R. Sime's and P. A. E. Henshaw's forfeited Leases
42163/55, 56/214, 41890/55, and 25097/74.

Fitzgerald District (about three miles west of Dowak). Corr. No. 5640/25. (Plan 392/80, A & B 1 & 2.) Locations 460, 459, and 1144, containing 2,000a. 0r. 5p., at 6s. 9d. per acre; classification pages 31 and 32 of File 70/22; subject to existing Agricultural Bank and Industries Assistance Board indebtedness; being L. A. Weeks' and S. Crouch's forfeited Leases 39449/55, 41717/55, and 24909/74.

Fitzgerald District (about 10 miles north-east of Dowak).

Corr. No. 2956/30. (Plan 392/80, C & D1.) Locations 572 and 1027, containing 2,017a. 3r. 27p. at 6s. 3d. per acre; classification page 4 of File 2956/30 and page 42 of File No. 5608/25; subject to existing Agricultural Bank and Industries Assistance Board in debtedness and to mining conditions; being W. P. Fagan's and C. W. L. Holt's forfeited Leases 55/1959 and 41984/55.

Fitzgerald District (about nine miles west of Dowak). Corr. No. 6988/26. (Plans 392/80, A1, and 11/300.) Locations 526, 1196, 525, and 856, containing 2,002a. 3r. 19p., at 5s. 9d. per acre; classifications page 10 of File 800/27; subject to Agricultural Bank and Industries Assistance Board indebtedness; being B. Pozzi and E. M. McGuckin's forfeited Leases 42147/55, 25379/74, and 42628/55.

Fitzgerald District (about nine miles east of Grass Patch).

Corr. No. 1983/28. (Plan 402/80, D & E1.) Locations 345, 346, and 857, containing 1,879a. 3r. 39p, at 6s. 6d. per acre; classifications pages 10 and 11 of File 5490/21; subject to existing Agricultural Bank and Industries Assistance Board indebtedness; being J. Thompson's and A. Salminen's forfeited Leases 55/1005, 42427/55, and 25727/74.

Fitzgerald District (about three miles north-west of Grass Patch).

Corr. No. 6094/10. (Plan 402/88, C & D1.)
Locations 46 and 49, containing 2,000 acres, at 5s. 9d.
per acre; classifications page 5 of File 6094/10 and page
7 of File 6713/10; subject to existing indebtedness to
Agricultural Bank and Industries Assistance Board,
Minister for Lands, and Colonial Treasurer; being J.
Townsend's and G. Stevenson's forfeited Leases 8687/56 and 8762/56.

Esperance District (about three miles north-east of Truslove)

Corr. No. 5389/23. (Plan 402/80, D2.)

Locations 882, 883 and 1302, containing 2,284a. Or. 29p., at 5s. 6d. per acre; classifications pages 15 and 16 of File 5490/21; subject to existing Agricultural Bank indebtedness; being W. A. Fraser's and H. S. Sharpe's forfeited Leases 40445/55, 42036/55, and 25265/74.

Fitzgerald District (near Red Lake).

Corr. No. 4891/30. (Plan 392/80, B & C4.)
Locations 82, 675, and 151, containing 2,272a. 2r. 29p., at 6s. 3d. per acre; classifications page 7 of File 2776/21, page 17 of File 5088/24, and page 4 of F.le 4891/30; subject to existing Agricultural Bank and Industries Assistance Board indebtedness; being A. Bell's and J. Bell's forfeited Leases 55/2321, 56/311, and 55/2068.

Esperance District (near Truslove).

Corr. No. 2890/25. (Plan 402/80, C2 & 3.)
Locations 587, 1038, 459, and 913, containing 1,612a.
Or. 38p., at 6s. 6d. per acre; classifications page 9 of File 2890/25 and page 38 of File 14176/10; subject to existing Agricultural Bank and Industries Assistance Board indebtedness; being W. J. Lowe's forfeited Leases 13136/56, 39576/55, and 22998/74.

Fitzgerald District (near Red Lake).

Corr. No. 13203/10. (Plan 392/80, C4.)

Location 104 and 83, containing 941a. 0r. 11p., at 7s. per acre; classifications page 11 of File 13203/10 and page 5 of File 12621/10; subject to existing Agricultural Bank and Minister for Lands' indebtedness; being C. D. Duke's and A. G. Ottrey's forfeited Leases 27375/ 55, 27071/55, and 15133/74.

Fitzgerald District (about three miles north of Grass Patch).

Corr. No. 4879/30. (Plans 402/80, C1, and 392/80,

Locations 95, 175, 51, and 751, containing 2,000 acres, at 5s. 9d. per acre; classifications page 112 of File 4551/10 and page 15 of File 6877/10; subject to existing Agricultural Bank and Industries Assistance Board indebtedness; being L. Mostachetti's and J. Smith's forfeited Leases 55/2061, 40373/55, and 23622/74.

Fitzgerald District (about eight unles east of Red Lake). Corr. No. 2616/23. (Plan 392/80, D & E4.)

Locations 402, 403, 790, and 628, containing 2,473a. 2r. 12p., at 5s. 6d. per acre; classifications pages 7 and 8 of 6194/21 and page 30 of 3760/23; subject to existing Agricultural Bank and I.A.B. indebtedness; being W. J. Maynard, J. C. Duke, and W. Deans' forfeited Leases 40112/55, 42643/55, 25969/74, and 56/284.

#### WEDNESDAY, 13th JANUARY, 1937.

ALBANY LAND AGENCY.

Hay District (near Frankland River Hall). Corr. No. 4445/11.

unsurveyed area, containing about 40 acres, bounded by lines commencing at the north-west corner of Location 98 and extending south 20 chains; thence 293deg. 23 chains, 306deg. 5 chains, 331deg. 6 chains, 303deg. 4 chains 50 links to the north boundary of Locations. tion 122; thence east along part of said north boundary to the starting point; bearings and distances approximate, at 10s. per acre, excluding survey fee and subject to any necessary survey. Reserve 11663 (Townsite) is hereby reduced.

Plantagenet District (near Mt. Hallowell). Corr. No. 1688/21. (Plan 456B/40, D1.)

Location 2086, containing 160 acres, at 8s. per acre; subject to the survey of a road passing through the location.

Plantagenet District (about 14 miles east of Mt. Barker).

Corr. No. 6443/28. (Plan 445/80, D4.)

Location 4583, containing 172a. 3r. 28p.; subject to classification and pricing and exemption from road rates for two years from date of approval of application; being J. E. Knight's forfeited Lease 68/1489.

#### BUNBURY LAND AGENCY.

Harvey Agricultural Area (two miles west of Yarloop).

Corr. No. 1116/36. (Plan 383A/40, C2.) Location 102, containing 113a. 2r. 11p.; subject to pricing.

Harvey Agricultural Area (11/2 miles westward of Yalup Brook).

Corr. No. 5050/19. (Plan 383A/40, C2.)

Location 201, containing 85a. 1r.; subject to pricing; classification page 50 of File 7169/21.

Uduc Agricultural Area (five miles west of Harvey). Corr. No. 4873/30. (Plan 383D/40, B4.)

The area, containing 28 acres, bounded on the north by Road No. 628, on the east by Lot 17, on the south by Lot 16, on the west by Road No. 617; subject to classification, pricing, and any necessary survey.

### GERALDTON LAND AGENCY.

Victoria District (four miles south of Mullewa). Corr. No. 1953/04, Vol. 4. (Plans 156B/40, D2, and

The area, containing about 320 acres, bounded on the north by Location 3965, on the east by Location 3966, on the south by Reserve No. 2138 and Location 1922, on the west by Location 3733 and the production north of its east boundary; subject to survey and pricing; classification page 349 of File 1953/04, Volume 4. Reserve 21602 (Public Utility) is hereby reduced.

#### NARROGIN LAND AGENCY.

Williams District (near Jitarning).

Corr. No. 2348/36. (Plan 377/80, D4.)

The area, containing about 150 acres, bounded on the west and north by Location 12312, on the eastward by a road passing along the western boundary of Location 12664, on the south by Location 9255; subject to classification and pricing.

Williams District (about 15 miles west of Jitarning). Corr. No. 12824/09. (Plan 377D/40, B4.)

Location 4491, containing 117a. 3r.; subject to classification and pricing; subject to exemption from road rates for two years from date of approval of application; being A. S. Spark's forfeited Lease 25676/55.

Roe District (about 24 miles north of Newdegate). Corr. No. 1788/31. (Plan 375/80, B & C3.)

Location 1723, containing 2,268a. Or. 7p., at 8s. per aere; classification page 13 of 582/28; subject to exemption from road rates for two years from date of approval of application; being E. V. Smith's forfeited Lease 68/3208.

Wellington District (about 10 miles north of Darkan). Corr. No. 6572/24. (Plan 410B/40, D1.)

Location 3980, containing 480a. 1r. 9p., at 3s. 9d. per acre; classification page 5 of 6572/04; subject to exemption from road rates for two years from date of approval of application and to the condition that the poison must be eradicated to the satisfaction of the Minister for Lands before the Crown grant will issue and to the reservation of all marketable timber to the Crown; being L. S. Cowcher's forfeited Lease 19678/68.

Williams District (about four miles west of Yornaning). Corr. No. 4407/18. (Plan 378D/40, B4.)

Location 7573, containing 121a. 1r. 7p., at 3s. per acre; classification page 4 of 4407/18; subject to exemption from road rates for two years from date of approval of application; also to the poison being eradicated to the satisfaction of the Minister for Lands before the Crown grant will issue; being P. Harris's forfeited Lease 11336/68.

#### NORTHAM LAND AGENCY.

Avon District (near Yardaginning).

Corr. No. 1588/95. (Plan 3D/40, B4.) Location 13841, containing 27a. 2r. 10p., at 15s. per acre; classification page 142 of File 1588/95. Reserve 12714 (Excepted from Sale) is hereby reduced. Avon District (near Dewar Pool).

Corr. No. 7092/98. (Plan 27A/40, A2.)

The area, containing 5a. 1r., bounded on the north-westward by Locations 93 and 82, on the north-eastward by Location 101, on the southward by Road No. 23, and being the whole of the land comprised in Reserve 5973 (Public Utility) which is hereby cancelled, at £1 10s. per acre; classification page 15 of File 7092/98.

Ninghan District (about eight miles east of Cadoux).

Corr. No. 2251/28. (Plan 56/80, C & D2.) Location 2304, containing 1,260a. 1r. 22p., at 6s. 9d. per acre; classification page 16 of 2624/25; subject to existing Agricultural Bank and I.A.B. indebtedness and cropping lease expiring 28/2/38, and the right of resumption by the Government for railways or other public purposes without compensation, except for any improvements so resumed; being D. A. Campbell's forfeited Lease 68/254.

Avon District (about 12 miles east of Narembeen).

Corr. No. 24/27. (Plan 5/80, D4.)
Location 24942, containing 1,504a. 1r. 6p.; subject to pricing; classification page 7 of 24/27; subject to exemption from road rates for two years from date of approval of application; being M. W. Bowley's forfeited Lease 21680/68.

Avon District (about seven miles east of Merredin).

Corr. No. 555/28. (Plan 24/80, B & C2.)
Locations 25295 and 26514, containing 779a. 3r. 20p., at 5s. per acre; classification page 8 of 555/28; subject to exemption from road rates for two years from date of approval of application; being L. W. E. McCorkill's forfeited Leases 68/1542 and 68/3827.

Ninghau District (about three miles east of Kalannie). Corr. No. 6112/26. (Plan 65/80, B1 & 2 and C1 & 2.) Locations 2530, 2124, and 2125, containing 1,577a. 3r. 25p., at 5s. 9d. per acre; classificatious page 18 of 6112/26 and page 5 of 1567/23; subject to existing Agricultural Bank indebtedness; being L. C. Butcher's forfeited Leases 42352/55, 17182/68, and 23677/74.

Victoria District (about 10 miles west of Nugadong). Corr. No. 808/33. (Plan 89/80, B4.)

Locations 7762 and 5857, containing 300a. Or. 19p., at 9s. 9d. per acre; classification page 24 of 4220/15; subject to exemption from road rates for two years from date of approval of application; being R. G. O'Brien's forfeited Leases 68/3845 and 74/1653.

Avon District (about 11 miles south of Yelbeni).

Corr. No. 14671/08. (Plan 34/80, A4.) Location 11481, containing 609 acres, at 11s. per acre; classification page 28A of 14671/08; subject to existing Agricultural Bank and Industries Assistance Board indebtedness and a cropping lease expiring 28/2/38; being S. Hollis' forfeited Lease 22356/55.

#### PERTH LAND AGENCY.

Peel Estate (about one to three miles east of Wellard). Corr. No. 4901/24. (Plan Peel Estate.)

Corr. No. 4901/24. (Plan Peel Estate.)
Lots 20 and 27, containing 114a. 2r. 28p.; price per acre—£2 18s. 6d.; total purchase money—£335 8s. 6d.; half-year's instalment as deposit—£2; half-yearly instalment over 29½ years, including interest:—to returned soldiers, at 4½ per cent. per annum—£10 5s. 6d.; to civilians, at 5 per cent. per annum—£10 17s. 10d.; Lot 39, containing 26a. 3r. 6p.; price per acre—£7 8s.; Lot 40, containing 63a. 3r. 38p.; price per acre—£1 3s.; Lot 41, containing 42a. 2r. 28p.; price per acre—£3; total purchase money—£399 16s. 10d.; half-year's instalment as deposit—£2; half-yearly instalment over 29½ years, including interest:—to returned soldiers, at 4½ ment as deposit—£2; half-yearly instalment over 29½ years, including interest:—to returned soldiers, at 4½ per cent. per annum—£12 5s. 2d.; to civilians, at 5 per cent. per annum—£12 19s. 10d.; Lot 60, containing 65a. 3r. 25p.; price per acre—£5; total purchase money—£329 10s. 8d.; half-year's instalment as deposit—£2; half-yearly instalment over 29½ years, including interest:—to returned soldiers, at 4½ per cent. per annum—£10 14s. 1d.; to civilians, at 5 per cent. per annum— £10 14s.; subject to the conditions applying to selection in this Estate and payment for improvements, if any. This notice supersedes Gazettes dated 10th October, 1926, and 22nd October, 1924.

SOUTHERN CROSS LAND AGENCY.

Yilgarn District (near Keane's Siding).

Corr. No. 472/23. (Plan 36/80, C & D 3 & 4.) Location 437, containing 1,000a. 1r. 24p., at 11s. per acre; classification page 12 of 5033/22; subject to Agricultural Bank and Industries Assistance Board indebtedness and to Goldfields Water Supply timber conditions; being G. W. Nunn's forfeited Lease 39841/55.

Yilgarn District (about 11 miles north of Southern Cross).

Corr. No. 4595/28. (Plan 36/80, E1.) Location 1275, containing 1,025a. 3r. 18p., at 9s. per acre; classification page 7 of 4595/28; subject to existing Agricultural Bank indebtedness and to the condition that all marketable timber is reserved to the Crown; being W. N. Melrose's forfeited Lease 55/1471.

Yilgarn District (about 11 miles north-east of Southern Cross).

Corr. No. 4176/26. (Plan 36/80, F1 & 2.) Location 722, containing 1,436a. 2r. 32p., at 7s. 6d. per acre; classification page 23 of 1103/23; subject to existing Agricultural Bank and Industrics Assistance Board indebtedness, to mining conditions and to the condition that all marketable timber is reserved to the Crown; being W. J. Hewer's (senior) forfeited Lease 13174/56.

#### WAGIN LAND AGENCY.

Roe District (near Lake Kathleen).

Corr. No. 3321/28. (Plan 389/80, B3.) Location 1604, containing 2,019a. Or. 34p.; subject to

Williams District (near Neendaling).

Corr. No. 54/35. (Plan 387/80, B4.) Location 10794, containing 887a. 2r. 17p., at 9s. per acre; classification page 88 of 3713/10, Vol. 1.; subject to existing Agricultural Bank indebtedness and the right of resumption by the Governmen' for railways or other public purposes, without compensation, except for any improvements so resumed; being H. N. Stabler's cancelled application. celled application.

#### THURSDAY, 14th JANUARY, 1937.

#### BRIDGETOWN LAND AGENCY.

Nelson District (at Boojetup).

Corr. No. 1455/24. (Plan 439C/40, E4.) Location 9540, containing 3a. 2r. 21p., at 10s. per acre; available to adjoining holder only. Reserve 18615 (School Site) is hereby cancelled.

Nelson District (five miles west of Boyup Brook).

Corr. No. 123/24. (Plan 415D/40, A4.)
The unsurveyed area, containing about 315 acres, bounded on the north-eastward by Road No. 5360, on the south-eastward by Road No. 2276, and on the west by State Forest No. 29; subject to survey, classification, pricing, and to the usual timber reservation conditions.

Preston Agricultural Area (adjoining Brookhampton). Corr. No. 10690/00. (Plan 414A/40, Cl & 2.) That portion of Lot 20, containing about 20 acres, bounded by lines commencing at its south-east corner and extending west along its south boundary to its south-western corner; thence northwards along its western boundary to the south-western corner of Lot 321; thence east, north, and west along boundaries of said Lot 321 to the western boundary of Lot 20 aforesaid: thence northward along said western boundary for said; thence northward along said western boundary for about 5 chains; thence east through said Lot 20 to its east boundary; thence south to the starting point; subject to survey, classification, and pricing. Reserve 7860 (Timber) is hereby reduced.

Sussex District (near Burnside).

Corr. No. 1159/17. (Plan 440A/40, Al.) Location 1292, containing 284a. 3r. 9p., a acre; classification page 11 of File 1159/17. at 8s. per

Sussex District (near Milyeaanup Swamp). Corr. No. 2115/36.

The unsurveyed area, containing about 18 acres, bounded by lines commencing at the north-east corner of Location 286 and extending west and south along its of Location 286 and extending west and south along its north and part of its west boundary to the north boundary of Location 372; thence west along said north boundary to the south-east corner of Location 1334; thence north and west along boundaries of the latter to its north-west corner; thence north to the south-eastern side of Road No. 1542; thence north-eastward to the south-western side of a road passing through Location 704; thence south-eastward along said south-western side of road to a west boundary of Location 704; thence south along said west boundary to the starting point; subject to survey, classification, and pricing. subject to survey, classification, and pricing.

Sussex District (about 21/2 miles south of Tutunup). Corr. No. 1684/36. (Plan 413C/40, F3.)

The unsurveyed area, containing about 90 acres, bounded by lines commencing at the south-west corner of Location 1784 and extending east along its south boundary to its south-east corner; theuce south about 35 chains; thence west to a point one chain east from the east boundary of Location 1794; thence north one chain from and parallel to the east boundaries of said Location 1794 and Location 1792 to the starting point; subject to survey, classification, and pricing.

#### WEDNESDAY, 20th JANUARY, 1937.

#### BUNBURY LAND AGENCY.

Wellington District (Trigwell Estate, near Boyanup).

Corr. No. 3600/20. (Plan 411D/40, A4.)
Open under Part V. of "The Land Act, 1933-1934," as modified by Part VIII.
Lot 2555, containing 170a. 0r. 24p.; price per acre—35s.; purchase money—£297 15s. 3d.; half-yearly instalments for five years, interest only:—to returned soldiers, at 4½ per cent. per annum—£6 14s.; to civilians, at 5 per cent. per annum—£7 8s. 11d.; half-yearly instalments over 35 years, including principal and interest. stalments over 35 years, including principal and interest: to returned soldiers at  $4\frac{1}{2}$  per cent. per annum—£8 6s.; to civilians, at 5 per cent. per annum—£8 16s. 7d.; subject to existing Agricultural Bank indebtedness and conditions applying to this Estate; being S. T. Lawrance's forfeited Lease 20/1623.

### NARROGIN LAND AGENCY.

Williams District (Abercorn Estate, four miles north of Culbin).

Corr. No. 7830/20. (Plan 384C/40, F4.) Open under Part V. of "The Land Act, 1933-1934," as modified by Part VIII.

as modified by Part VIII.

Lot 12068, containing 1,044a. Or. 32p.; price per acre—17s. 6d.; purchase money—£913 13s. 6d.; half-yearly instalment for first five years, interest only:—to returned soldiers, at 4½ per cent. per annum—£20 11s. 2d; to civilians, at 5 per cent. per annum—£21 16s. 10d.; half-yearly instalment for balance (35 years), including interest:—to returned soldiers, at 4½ per cent. per annum—£25 9s. 5d.; to civilians, at 5 per cent. per annum £27 1s. 11d.; subject to existing Agricultural Bank indebtedness; this notice supersedes the gazettal dated 7/4/33 dated 7/4/33.

#### PERTH LAND AGENCY.

Peel Estate (about two miles west of Karnup).

Corr. No. 561/34. (Plan Peel Estate.) Lot 576, containing 43a. Or. 29p.; purchase price— £113 10s; first half-year's instalment as deposit—£2; half-yearly instalment over 29½ years, including interest, -to returned soldiers, at 4½ per cent. per annum—£3 8s. 11d.; to civilians, at 5 per cent. per annum—£3 13s. 2d.; subject to conditions applying to selection in this Estate; being L. M. Whitworth's forfeited Lease 347/

# SOUTHERN CROSS LAND AGENCY.

Jilbadji District (about 23 miles south of Moorine Rock).

Corr. No. 4892/28. (Plan 23/80, B & C 3 & 4.) Location 517, containing 1,020a. 1r. 21p., at 15s. 6d. per acre; classification page 35 of 5957/27, Vol 1; sub-

ject to existing Agricultural Bank and I.A.B. indebtedness and mining conditions; being F. Watson's forfeited Lease 55/1255.

#### WEDNESDAY, 27th JANUARY, 1937.

NORTHAM LAND AGENCY.

Ninghan District (about three miles north of Ballidu).

Corr. No. 5784/24. (Plan 64/80, E3 & 4.) Location 2274, containing 2,497a. 2r. 14p., at 2s. 6d. per acre; classification page 3 of 5784/24; and Location 2107, containing 259a. 3r. 18p., at 2s. 6d. per acre; classification page 3 of 1298/23; subject to payment for improvements, if any, and to the application of road rate exemption; being H. D. Jones' forfeited Leases 19505/68 and 16603/68.

#### PERTH LAND AGENCY.

Herne Hill Estate (Swan District).

Corr. No. 532/20. (Plan Herne Hill Estate.) Open under Part V. of "The Land Act, 1933-4," as modified by Part VIII.

Lot 2573, containing 10a. 1r. 31p.; price per acre£16; purchase money—£167 2s.; half-yearly instalments
for first five years, interest only.—to returned soldiers,
at 4½ per cent. per annuu—£3 15s. 2d.; to civilians, at
5 per cent. per annum—£4 3s. 7d.; half-yearly instalments for 35 years, including interest:—to returned soldiers, at 4½ per cent. per annum—£4 13s. 2d.; to civilians, at 5 per cent. per annum—£4 19s. 2d.; subject to existing Agricultural Bank indebtedness; being R. P. Ducas' forfeited Lease 20/1446.

Peel Estate (near White Lake, Peel Estate).

Corr. No. 2349/23.

Corr. No. 2349/23.
Location 283, containing 31a. 1r. 11p.; purchase money—£18 15s. 9d.; Location 284, containing 31a. 3r. 7p.; purchase money—£12 14s. 4d.; Location 285, containing 51a. 3r. 28p.; purchase money—£23 7s. 4d.; Location 301, containing 46a. 0r. 14p.; purchase money—£24 3s. 11d.; Location 302, containing 50a. 3r. 15p.; purchase money—£20 6s. 9d.; and Location 303, containing 52a. 3r. 3p.; purchase money—£21 2s. 2d., plus interest at 5 per cent to civilians and 4½ per cent, to returned soldiers, over 30 years; classifications pages 101 to 106 of File 2349/23.

# SALMON GUMS LAND AGENCY.

Esperance District (near Caitup Siding).

Corr. No. 4612/29. (Plan 423/80, D3.)
Location 1044, containing 960a. 1r. 20p., at 1s. 9d.
per acre; and Location 1045, containing 266a. 3r. 10p.,
at 2s. 6d. per acre; classification page 7 of 4612/29;
subject to exemption from road rates for two years from
date of approval of application; being R. Long's forfeited Lease 68/2925.

#### THURSDAY, 28th JANUARY, 1937.

BRIDGETOWN LAND AGENCY.

Nelson District (about seven miles west of Palgarup).

Corr. No. 4230/32. (Plan 439C/40, E3.) Location 9461, containing 84a. 3r. 22p., at 16s. per acre; classification page 16 of 53/23; subject to payment for improvements and the conditions applying to selection in this district; being G. Jones' forfeited Lease 74/1184.

#### Sussex District.

Sussex District.

Corr. No. 251/31. (Plan 413C/40.)
Location 1824, containing 99a. 1r. 20p.; subject to pricing; Location 1883, containing 100a. 0r. 28p.; purchase price £213, including improvements; Location 1835, containing 100a 0r. 37p.; purchase price £185, including improvements; Location 1886, containing 107a. 1r. 16p.; purchase price £269, including improvements; Location 1887, containing 106a. 1r. 28p.; purchase price £272, including improvements; Location 1889, containing 101a. 2r. 30p.; purchase price £252, including improvements; Location 3021, containing 137a. 2r. 24p.; subject to pricing. pricing.

G. L. NEEDHAM, Under Secretary for Lands.

#### THE ROAD DISTRICTS ACT, 1919-1934. Closure of Road.

I, JAMES PATERSON, being the owner of land over or along which the portion of road hereunder described passes, have applied to the Denmark Road Board to close the said portion of road, viz.:—

#### Denmark.

1419/29.

D. 242:—That portion of Scotsdale road one chain wide bounded by lines commencing at the south-east corner of Denmark Estate Lot 377 and extending west along part of the north boundary of Lot 374 to the along part of the north boundary of Lot 374 to the latter's north-east corner; thence 16deg. 37min. 4 chains 66.2 links, 358deg. 46min. 3 chains 38.4 links, 342deg. 10min. 6 chains 77.9 links; thence 257deg. 21min. 100.4 links to the eastern boundary of said Lot 77; thence southward along part of said eastern boundary to the starting point. (Plan 452C/40, E4.)

#### JAS. PATERSON.

I, Herbert Samuel Thorne, on behalf of the Denmark Road Board, hereby assent to the above application to close the road therein described.

> H. S. THORNE, Chairman Denmark Road Board.

29th December, 1936.

#### THE ROAD DISTRICTS ACT, 1919-1934.

Closure of Road.

I, THE Minister for Lands, being the owner of land over or along which the portion of road hereunder described passes, have applied to the Kellerberrin Road Board to close the said portion of road, viz.:—

#### Kellerberrin.

Corres. No. 1224/36.

K. 241:—The surveyed road passing along the east boundary of Avon Location 16782; from a surveyed road at its north-east corner to a surveyed road at its southeast corner. (Plans 25/80, C4, and 4/80, C1.)

#### G. L. NEEDHAM,

for Minister for Lands

I, Sydney James Forster, on behalf of the Kellerberrin Road Board, hereby assent to the above application to close the road therein described.

#### S. J. FORSTER, Chairman Kellerberrin Road Board.

12th December, 1936.

Date Not		Nature of Work.	Date and Time for Closing.	Where and when Conditions of Contract, etc., to be seen.		
19: Dec.	36. 30	Bluff Point School—Septic Tank Installation (8692)	1937. (2·30 p.m. on Tuesday) 19th January	Contractors' Room, Perth, and P.W.D., Geraldton, o		
Dec. 193 Jan	30 37. 6	Coolgardie Infauts' School—Sale (8693) Perth City Markets—Purchase, Demolition, and Removal of (8694)	19th January 26th January	and after 5th January, 1937. Contractors' Room, Perth, and P.W.D., Kalgoorlic on and after 5th January, 1937. Contractors' Room, Perth, on and after 12th January, 1937.		

Tenders, together with the prescribed deposit, are to be addressed to "The Hon, the Minister for Public Works," and marked "Tender," and will be received at the Public Works Office, Perth. The lowest or any tender will not necessarily be accepted.

C. A. MUNT, Under Secretary for Public Works.

#### BAYSWATER ROAD BOARD TOWN PLANNING SCHEME.

THE resolution to amplify and amend Scheme as hereunder is notified for public information.

# DAVID L. DAVIDSON, Town Planning Commissioner.

Notice is hereby given that the Road Board of Bayswater on the 21st December, 1936, passed the following resolution:-

Resolved that the Road Board, in pursuance of Resolved that the Road Board, in pursuance of section 7, Subsection 4, of "The Town Planning and Development Act, 1928," amplify and amend the Bayswater Town Planning Scheme (T.P.B. 448/33 gazetted on 12th April, 1935), in so far as it applies to Shopping Areas, by including Lot 3, Dia. 8312, Swan Location W (L.T.O. Dia. 10398), being architicity of Little 4, Ed. (Phile 2019). being resubdivision of Lots 4, 5, and 6, Dia. 8312, which is situated at the corner of Guildford and Grosvenor roads, Bayswater, in the shopping area, and which is shown on Plan No. 1 by a red border around Lot 3.

And notice is hereby further given that Plan No. 1 referred to in the above resolution has been deposited at the Town Hall, Slade street, Bayswater, and will be open to inspection by all persons interested, without payment of any fee, between the hours of 10 a.m. and 4 p.m., Mondays to Fridays, and 10 a.m. to 12 noon Saturdays.

Any objection to the above proposed amendment should be sent in writing to the secretary of the Bayswater Road Board before the 21st January, 1937.

Dated the 31st day of December, 1936.

E. A. P. TIMMS, Secretary.

# METROPOLITAN WATER SUPPLY, SEWERAGE, AND DRAINAGE DEPARTMENT.

Perth, 6th January, 1937.

M.W.S. 1703/36,

M.W.S. horsely given of the intention of the Minister for Water Supply, Sewerage, and Drainage to undertake the construction of the works hereinafter described, by virtue of the powers contained under the provisions of "The Me ropolitan Water Supply, Sewerage, and Drainage Act, 1909":—

Description of Proposed Works, Metropolitan Sewerage, Victoria Park District, Reticulation Area No. 5, Victoria Park:—6-inch and 4-inch diameter pipe sewers, with all manholes and other apparatus connected therewith.

The Locality in which the Proposed Works will be Constructed:—Portion of the Municipality of Perth, between the South-Western Railway and Gerard street and Atbany road, and Gresham and Miller streets and Dane street, within the boundaries described hereunder and as shown in blue on Plan M.W.S.S. & D.D., W.A., No.

The Purposes for which the Proposed Works are to be Constructed:—To connect premises to the main sewer

for drainage purposes.

The Area and the Parts of which are intended to be The Area and the Parts of which are intended to be Drained:—Commencing at a point in the centre of the South-Western Railway Reserve opposite the north-west corner of Lot No. 274, Kitchener avenue, and proceeding in a generally south-easterly direction along the centre of the South-Western Railway Reserve to a point opposite the north-east cerner of Lot No. 448, Kitchener avenue; thence south-west across Railway Reserve and Kitchener avenue, and along the centre cert. serve and Kitchener avenue and along the south-east boundary of Lot No. 448, Kitchener avenue, to the north-west corner of Lot No. 461, Sunbury road; thence south-east along the north-east boundary of the said Lot No. 461, Sunbury road, and Lot No. 2, Sunbury road,

to the east corner of Lot No. 2, Sunbury road; thence south-west along the south-east boundary of the said Lot No. 2, Sunbury road and its prolongation to the centre of Sunbury road; thence south-east along the centre of or Sunbury road; thence south-east along the centre of Sunbury road to a point opposite the north-east corner of Lot No. 428, Sunbury road; thence south-west across Sunbury road and along the south-east boundary of the said Lot No. 428, Sunbury road, to the north corner of Lot No. 435, Teague street; thence south-east along the north-east boundary of the said Lot No. 435, Teague street; the said Lot No. 435, Teague street, the the cast course of Lot No. 435, Teague street, the the cast course of Lot No. 435, Teague street. street, to the east corner of Lot No. 435, Teague street; thence south-west along the south-east boundary of Lot No. 435, Teague street and its prolongation to the centre No. 435, Teague street and its prolongation to the centre of Teague street; thence south-east along the centre of Teague street to the centre of Miller street; thence south-west along the centre of Miller street to the centre of Gerard street; thence south-east along the centre of Gerard street to the centre of Cardiff street; thence north-east along the centre of Cardiff street; thence north-east along the centre of Cardiff street to a point opposite the north-west corner of Lot No. 2, Cardiff street; thence south-east across Cardiff street and along the north-east boundary of Lot No. 2, Cardiff street and its prolongation to and across the right-of-way between its prolongation to and across the right-of-way between Cardiff and Mint streets and along the north-east boundary of Lot No. 3, Mint street and its prolongation to the centre of Mint street; thence south-west along the centre of Mint street to a point opposite the north-west corner of Lot No. 30, Mint street; thence south-east across Mint street and along the north-east boundary of Lot No. 30, Mint street and its prolongation to and across the right-of-way between Mint and Lakeview streets and along the north-east boundary of Lot No. 10 Lakeview street and its prolongation to the Lot No. 10, Lakeview street and its prolongation to the centre of Lakeview street; thence north-east along the centre of Lakeview street to the centre of Carnarvon street; thence north-east across Carnarvon street and along the north-west boundary of Lot No. 3, Carnarvon street to the centre of the right-of-way between Carnarvon street and Beatty avenue; thence south-east along the centre of the said right-of-way to a point opposite the south-west corner of Lot No. 318, Beatty avenue; thence north-east across the said right-of-way and along the north-west boundary of Lot No. 318, Beatty avenue and its prolongation to the centre of Beatty avenue; thence south-east along the centre of Beatty avenue to a point opposite the east corner of Lot No. 323, Beatty avenue; thence south-west across Beatty avenue and along the south-east boundary of the said Lot No. 323, Beatty avenue and its prolongation to the centre of the right-of-way between Beatty avenue and Carnarvon street; thence south-east along the centre of the said right-of-way to a point opposite the centre of Lot No. 339, Carnarvon street; thence south-west along the centre of the said Lot No. 339, Carnarvon street and its prolongation to the centre of Carnarvon street; thence north-west along the centre of Carnarvon street to a point opposite the north-east corner of Lot No. 373, Carnaryon street; thence south-west across Carnaryon street and along the south-east boundary of Lot No. 373, Carnaryon street and its prolongation to and across

the right-of-way between Carnarvon and Kate streets, and along the south-east boundary of Lot No. 382 Kate street, to and across Kate street and along the south-east boundary of Lot No. 389, Kate street, to and across right-of-way between Kate and Gerard streets and its prolongation along the south-east boundary of Lot No. 398, Gerard street, and its prolongation to the centre of Gerard street; thence south-east along the centre of Gerard street to a point opposite the north-east corner of Lot No. 242, Gerard street; thence southwest across Gerard street and along the south-east boun-dary of the said Lot No. 242, Gerard street and its prolongation to and across the right-of-way between Gerard and Swansea streets and along the south-east boundary of Lot No. 281, Swansea street and its pro-longation to and across Swansea street and along the south-east boundary of Lot No. 316, Swansea street to the right-of-way between Swansea and Hubert streets, and along the south-east boundary of Lot No. 355, Hubert street and its prolongation to the centre of Hubert street; thence north-west along the centre of Hubert street to a point opposite the south-east corner of Lot No. 397, Hubert street; thence south-west across Hubert street and along the south-east boundary of the said Lot No. 397, Hubert street and its prolongation to and across the right-of-way between Hubert street and Albany road and along the south-east boundary of Lot No. 439, Albany road and its prolongation to the centre of Albany road; thence in a generally north-westerly direction along the centre of Albany road to the centre of Miller street; thence north-east along the centre of Miller street to the centre of Lichfield street; thence north-west along the centre of Lichfield street to the centre of Gresham street; thence north-east along the centre of Gresham street to the centre of Teague street; thence north-west along the centre of Teague street to a point appearance that the centre of Teague street to a point opposite the south-west corner of Lot No. 241, Teague street; thence north-east across Teague street and along the south-east boundary of Lots Nos. 242 and 236, Teague street and its prolongation to the centre of Sunbury road; thence north-west along the centre of Sunbury road to a point opposite the west corner of Lot No. 284, Sunbury road; thence north-east across Sunbury road and along the north-west boundaries of the said Lot No. 284, Sunbury road and Lot No. 274, Kitchener avenue, to and across Kitchener avenue and Railway Reserve to the point of commencement, as shown in blue on Plan M.W.S.S. & D.D., W.A., No. 5833.

The Times when and Places at which Plans, Sections, and Specifications may be Inspected:—At the Office of the Minister for Water Supply, Sewerage, and Drainage, The Barracks, St. George's place. Perth, for one month on and after the Eighth day of January, 1937, between the hours of 10 a.m. and 3 p.m.

> H. MILLINGTON, Minister for Water Supply, Sewerage, and Drainage.

Public Works Act, 1902-1933.

P.W. 1633/35; Ex. Co. No. 2514.

LAND ACQUISITION.

Wongan-Ballidu Road Board-Public Hall and Sports Ground at Lake Hinds,

NOTICE is hereby given, and it is hereby declared, that the several pieces or parcels of land described in the Schedule hereto—being all in the Melbourne District—have, in pursuance of the written approval under the "Road Districts Act, 1919–1934," and the "Public Works Act, 1902–1933," of His Excellency the Lieutenant-Governor, acting by and with the advice of the Executive Council, dated the 31st day of December, 1936, been compulsorily taken and set apart for the purposes of the following public work, namely: Public Hall and Sports Ground at Lake Hinds.

And further notice is hereby given that the said pieces or parcels of land so taken and set apart are marked off and more particularly described and shown coloured green on Plan, P.W.D., W.A. 28226 (L.T.O. Diagram 10365), which may be inspected at the Office of the Minister for Works, Perth.

And it is hereby directed that the said land shall vest in the Wongan-Ballidu Road Board for an estate in fee simple in possession for the public work herein expressed, freed and discharged from all trusts, mortgages, charges, obligations, estates, interests, rights-of-way or other easements whatsoever.

tions, estates, interests, rights-of-way or other easements whatsoever.

SCHEDULE.

No. on Plan P.W.D., W.A., No. 28226.	Owner or Reputed Owner.	Description.	Quantity.
1	Ivy Mary Bryan, executrix of the will of Patrick Augustine Bryan, deceased	portion of Melbourne Location 1832 (Certificate of Title Volume 1008, Folio 289)	a. r. p. 10 0 0

Certified correct this 29th day of December, 1936.

H. MILLINGTON, Minister for Works.

JAMES MITCHELL, Lieutenant-Governor in Executive Council. Dated this 31st day of December, 1936.

#### WAGIN WATER BOARD.

Notice of intention to Construct Water Works in accordance with the provisions of the Water Boards Act No. 4, 1904.

NOTICE is hereby given that the Minister intends to proceed with works as follows:-

Description of the Proposed Works.	Localities at which they will be Constructed.	The Purpose for which they are to be Constructed, and the parts of the Water Area to be supplied with Water.	The Times when and Place at which the Plans, Specifications, and Books of Reference may be inspected.
The laying of a 1-inch G.I. main, with all necessary valves and apparatus	From existing 1-inch main in Vernal street castwards along Vernal street to Lot 464	portions of the Townsite	At the Office of the Wagin Water Board, Wagin, on and after the 28th day of December, 1936, between the hours of 10 a.m. and 3 p.m.

Dated this 15th day of December, 1936.

H. GLADSTONES, Chairman Wagin Water Board.

#### WATER BOARDS ACT No. 4, 1904.

Estimates, Wagin Water Board.

Estimated cost £31; estimated annual earnings £6 0s. 0d.; annual value £40 0s. 0d.

H. GLADSTONES, Chairman Wagin Water Board.

Dated this 15th day of December, 1936.

# THE WATER BOARDS ACT, 1904. Bunbury Water Board.

Notice of Rate in the Bunbury Water Area. NOTICE is hereby given that, under the powers conferred by the above-mentioned Act, the Bunbury Water Board has ordered a Rate of One shilling and sixpence in the Pound for the Bunbury Water District to be made and levied for the year ending 31st December, 1937, upon all rateable land entered in the Rate Book, the making up of which is published in the Government Gazette of the 8th January, 1937, and local newspaper of the 6th January, 1937; that the Minimum Rate of each tenement liable to be rated shall be One pound and for vacant land Fifteen shillings, and that a Memorandum of such order has been duly entered in the Rate Book and signed.

The said Rate is now payable in accordance with the By-laws made under the aforesaid Act.

By order of the Bunbury Water Board,

CHAS. B. VINCENT, Secretary.

#### THE WATER BOARDS ACT, 1904.

NOTICE is hereby given that the Rate Book for the year ending 31st December, 1937, of all land in the Bunbury Water Board District and liable to be rated under the above-mentioned Act has been made up and is open for inspection by Ratepayers.

CHAS. B. VINCENT, Secretary.

Bunbury, 29th December, 1936.

THE ROAD DISTRICTS ACT, 1919-34.

Cue Road Board—Redivision into Wards—Notice of Intention.

Department of Public Works, Perth, 16th December, 1936.

P.W. 241/35.

IT is hereby notified, for general information, that it is the intention of His Excellency the Lieutenant-Governor, under the provisions of "The Road Districts Act, 1919-1934," for redivide the Cue Road District into five Wards, with the rames, boundaries, and number of members allotted to each Ward as described in the Schedule hereto.

Plans showing the proposed boundaries may be seen at the Local Government Office, Department of Public Works, Perth.

(Sgd.) C. A. MUNT, Under Secretary for Public Works.

#### Schedule.

# CUE ROAD DISTRICT. Redivision into Wards.

Day Dawn Ward.

Bounded on the eastward by a line commencing on the northern boundary of the District at the north-east corner of Pastoral Lease 394/944 and extending south along the easternmost and west along a south boundary of said Lease to a north-west corner of Pastoral Lease 394/679; thence south along the westernmost boundary of the latter lease and the west boundary of the Tuckanarra Common to the north boundary of Pastoral Lease narra Common to the north boundary of Fastoral Lease 394/822; thence west and south along part of the north and part of the west boundary of Pastoral Lease 394/822 and west along the north-most boundary of Pastoral Lease 394/484 to a north-west corner of the latter; thence southward along western boundaries of said Lease 394/484 and the westernmost boundary of Lease 394/574 to a north boundary of Pastoral Lease 394/953; thence east, south, and west along a south, a west, and a north boundary of Lease 394/574 to a north-east corner of Pastoral Lease 394/928; thence south, east, and again south along an east, a north, and again an east boundary of the last-mentioned lease to a north boundary of Pastoral Lease 394/541; thence west and south and again west and again south along north and west boundaries of the last-mentioned pastoral lease to the southern boundary of the District, excluding Big Bell and Cue Wards; on the southward, westward, and the northward by parts of the District boundaries. (3 members.)

#### Tuckanarra Ward.

Bounded on the westward by the eastern boundary of the Day Dawn Ward above described; on the northward, eastward, and southward by parts of the District boundaries, excluding Reedy Ward. (3 members.)

# Big Bell Ward.

All that piece and parcel of land contained within a circle having a radius of two and a half  $(2\frac{1}{2})$  miles from the Big Bell Post Office. (2 members.)

# Cue Ward.

Bounded by lines commencing at the western corner of Cue Townsite and extending 49deg. 54min. 72 chains; thence 139deg. 54min. 51 chains 34 links; thence 49deg. 54min. 20 chains; thence 139deg. 54min. about 28 chains 50 links; thence 229deg. 54min. 92 chains and 319deg. 54min. 79 chains 84 links to the starting point. (2 members.)

Reedy Ward.

All that piece and parcel of land contained within a circle having a radius of one and a half  $(1\frac{1}{2})$  miles from the Reedy Post Office. (2 members.)

### THE ROAD DISTRICTS ACT, 1919-1934.

Yilgarn Road District-Alteration of Ward Boundaries, Notice of Intention.

Department of Public Works,

P.W. 2256/24. Perth, 16th December, 1936.

IT is hereby notified, for general information, that it is the intention of His Excellency the Lieutenant-Governor, under the provisions of Section 8 of "The Road Di tricts Act, 1919-1934," to alter the Ward boundaries of the Yilgarn Road District by:-

- (1) severing those portions of the Southern Cross Ward described in Schedule A hereto and annexing them to the North Ward; and
- (2) severing that portion of the Southern Cross Ward described in Schedule B hereto and annexing it to the South Ward of the said District.

Plans showing the proposed alterations may be seen at the Local Government Office, Department of Public Works, Perth.

> (Sgd.) C. A. MUNT, Under Secretary for Public Works.

# YILGARN ROAD DISTRICT.

Schedule A.

 $\begin{array}{cccc} {\bf Transfer\ of\ Territory\ from\ Southern\ Cross\ Ward\ to\ the} \\ {\bf North\ Ward.} \end{array}$ 

(1) All that piece and parcel of land bounded on the north by a line commencing at the north-west corner of Vilgarn Agricultural Area Lot 12 and extending east along the north boundaries of Lots 12 to 16 inclusive to the north-east corner of the latter lot; on the east by a line commencing at the north-east corner of the latter lot and extending south along its east boundary and the east boundaries of Lots 7, 6, and 3 to the southeast corner of the last-mentioned lot; on the southward by a line commencing at said corner of the last-men-tioned lot and extending westward along southern boun-daries of Lots 3, 4, 74, and Miner's Homestead Lease 2, north, east, and again north along a west, a north, and north, east, and again north along a west, a north, and again a west boundary of said Lease 2 and the westernmost boundary of said Lot 74, west along part of the south boundary of Lot 75 and the south boundary of Lot 73, north along part of the west boundary of said Lot 73 and west to and along the south boundary of Lot 77, and north-westward along south-western boundaries of said Lot 77 and Lots 72 and 11 to a southwest appropriate the last mentioned; on the west by a line west corner of the last-mentioned; on the west by a line commencing at the last-mentioned point and extending north along the west boundaries of Lots 11 and 12 to the starting point at the north-west corner of the latter

All that piece and parcel of land, being the whole of Yilgarn Locations 48 and 49.

### Schedule B.

Transfer of Territory from Southern Cross Ward to South Ward.

All that piece and parcel of land, being the whole of Yilgarn Agricultural Area Lots 1 and 2.

THE ROAD DISTRICTS ACT, 1919-1934.

Buckland Hill Road Board-Renaming of District-Notice of Intention.

Department of Public Works,

P.W. 1077/30. Perth, 24th December, 1936.

IT is hereby notified, for general information, that it is the intention of His Excellency the Lieutenant-Governor, under the provisions of Section 8 of "The Road Districts Act, 1919-1934," to alter the name of the Buckland Hill Road District to that of the Mosman Park Road District.

(Sgd.) C. A. MUNT, Under Secretary for Public Works.

# THE ROAD DISTRICTS ACT. 1919-1934.

Belmont Park Road Board.

P.W. 1536/36.

THE Belmont Park Road Board, under the powers conferred by "The Road Districts Act, 1919-1934," with the approval of the Lieutenant-Governor, hereby directs and prescribes that in substitution for and in place of the fees set out in paragraph 3 of the By-laws made by the Board on the 22nd day of October, 1928, and published in the Government Gazette of the 16th day of November, 1928, the following be the scale of fees to be paid by any owner or builder to the Board in respect of all buildings to be erected or altered:—

Permit for new buildings of wood, iron, asbestos, brick, stone, or concrete-one shillings per 100 square feet of floor area (minimum fee 10s.).

Permit for any addition or alteration to any build-ing—one shilling per 100 square feet of floor area (minimum fee 2s. 6d.).

The expression "floor area," applied to a building, means the aggregate superficial areas of so many horizontal sections thereof as there are floors in the said building. The horizontal section of each floor shall be made at the point of its greatest surface dimensions, inclusive of external walls and of such portions the party wall as belong to the building and also of all verandahs and balcony floors, covered ways, and light

Made and passed by the Belmont Park Road Board on the 9th day of November, 1936.

A. E. ROWE,

Chairman.

P. S. STANTON, Secretary.

Recommended-

(Sgd.) H. MILLINGTON, Minister Controlling Local Government.

Approved by His Excellency the Lieutenant-Governor in Executive Council this 31st day of December, 1936.

> (Sgd.) L. E. SHAPCOTT, Clerk of the Council.

The ROAD DISTRICTS ACT, 1919-1934.

Gascovne-Minilya and Shark Bay Road Districts-Alteration of Common Boundary-Notice of Intention.

> Department of Public Works, Perth, 6th January, 1937.

P.W. 853/30.

IT is hereby notified, for general information, that it is the intention of His Excellency the Lieutenant-Governor, under the provisions of Section 8 of "The Road Districts Act, 1919-1934," to alter the common boundary between the Gascoyne-Minilya and Shark Bay Road Districts by severing that portion of the Gascoyne-Minilya Road District described in the Schedule hereto and annexing it to the Shark Bay Road District.

Plans showing the proposed alteration may be seen at the Local Government Office, Department of Public Works, Perth.

# Schedule.

All that piece and parcel of land bounded by lines commencing on the southern boundary of the Gascoyne-Minilya Road District at the south-west corner of late Pastoral Lease 3579/96 and extending north along its west boundary to its north-west corner; thence east and north along a south and an east boundary of Lease 394/487, and again east along a south boundary of said Lease 394/487 to its south-east corner on the west-ernmost boundary of Lease 394/690; thence south along part of said westernmost boundary of Lease 394/690 and east along its south boundary and a south boundary of Lease 394/691 to a north-east corner of late Pastoral Lease 3618/96; thence south along an east boundary of said late Lease 3618/96 to the southern boundary of the District; thence westward along part of said District boundary to the starting point.

(Sgd.) C. A. MUNT, Under Secretary for Public Works.

# THE ROAD DISTRICTS ACT, 1919-1934. Koorda Road Board.

Department of Public Works, P.W.W.S. 1020/28. Perth, 5th January, 1937.

IT is hereby notified, for general information, that His Excellency the Lieutenant-Governor has approved, under Section 170 of "The Road Districts Act, 1919-1934," of Tank A.A. 428, situate on Reserve \$\gamma 12596\$, being placed under the control and management of the Koorda Road Board.

(Sgd.) C. A. MUNT, Under Secretary for Public Works.

#### THE ROAD DISTRICTS ACT, 1919-1934.

Koorda Road Board.

Department of Public Works, P.W.W.S. 71/30. Perth, 5th January, 1937.

IT is hereby notified, for general information, that His Excellency the Lieutenant-Governor has approved, under the provisions of Section 170 of "The Road Districts Act, 1919-1934," of Tank A.A. 442, situate on Reserve \$\int 15821\$, being placed under the control and management of the Koorda Road Board.

(Sgd.) C. A. MUNT, Under Secretary for Public Works.

# THE ROAD DISTRICTS ACT, 1919-1934. Koorda Road Board.

Department of Public Works, P.W.W.S. 576/36. Perth, 5th January, 1937.

IT is hereby notified, for general information, that His Excellency the Lieutenant-Governor has approved, under the provisions of Section 170 of "The Road Districts Act, 1919-1934," of Tank A.A. 471, situate on Reserve ↑16245, being placed under the control and management of the Koorda Road Board.

(Sgd.) C. A. MUNT, Under Secretary for Public Works.

# THE ROAD DISTRICTS ACT, 1919-1934. Koorda Road Board.

Department of Public Works, P.W.W.S. 362/24. Perth, 5th January, 1937. IT is hereby notified, for general information, that His Excellency the Lieutenant-Governor has approved, under the provisions of Section 170 of "The Road Districts Act, 1919-1934," of Tank A.A. 452, situate on Reserve \$9231, being placed under the control and management of the Koorda Road Board.

(Sgd.) C. A. MUNT, Under Secretary for Public Works.

# THE ROAD DISTRICTS ACT, 1919-1934.

Koorda Road Board.

Department of Public Works, P.W.W.S. 10/24. Perth, 5th January, 1937. IT is hereby notified, for general information, that His Excellency the Lieutenant-Governor has approved, under the provisions of Section 170 of "The Road Districts Act, 1919-1934," of Well A.A. 208, situate on Reserve \$\tau\$12596, being placed under the control and management of the Koorda Road Board.

(Sgd.) C. A. MUNT, Under Secretary for Public Works.

# THE ROAD DISTRICTS ACT, 1919-1934.

Bridgetown Road Board.

Department of Public Works, P.W. 1/29. Perth, 5th January, 1937. IT is hereby notified, for general information, that His Excellency the Lieutenant-Governor has approved of the purchase of a Diesel RD4 Catterpillar Tractor as an undertaking for which money may be borrowed under Part VII. of "The Road Districts Act, 1919-1934," by the Bridgetown Road Board.

(Sgd.) C. A. MUNT, Under Secretary for Public Works.

# THE ROAD DISTRICTS ACT, 1919-1934.

Cue Road Board.

P.W. 2317/21. Perth, 5th January, 1937. IT is hereby notified, for general information, that His Excellency the Lieutenant-Governor has approved of the purchase of additional plant for the Electric Power House at Cue as an undertaking for which money may be borrowed under Part VII. of "The Road Districts Act 1919-1934" by the Cue Road Board.

(Sgd.) C. A. MUNT, Under Secretary for Public Works.

#### THE ROAD DISTRICTS ACT, 1919-34.

Road Board Elections.

Department of Public Works, Perth, 30th December, 1936.

IT is hereby notified, for general information, in accordance with Section 92 of "The Road Districts Act, 1919-34," that the following gentlemen have been elected members of the undermentioned Road Boards, to fill the vacancies shown in the particulars hereunder:—

Road Board.	Date of	Member Elected :		Ward,		How vacancy occurred. (a) Effluxion of	NT	Remarks.
	Election.	Surname.	Christian Names.	waru.	Occupation.	time. (b) Resignation. (c) Death.	Member.	Kemarks.
Wiluna Wongan- Ballidu	19-12-36 22-12-36	Johnston Barrett- Lennard	Alfred Laurence George Graham	Town Damboring	Surgeon Farmer	(b)	Turville, C. E Craig, W. W	Unopposed.

# THE MUNICIPAL CORPORATIONS ACT, 1906.

# Municipal Elections.

Department of Public Works, Perth, 30th December, 1936.

IT is hereby notified, for general information, in accordance with Section 113 of the Municipal Corporations Act, that the following gentlemen have been elected members of the undermentioned Municipal Councils, to fill the vacancies shown in the particulars hereunder:—

Municipal	Ward,	Date of	Memb	er Elected.	Occupation.	How vacancy occurred:	Name of Previous	Remarks.
Council.	ward.	Election.	Surname.	Christian Name.	Ocempanon.	(a) Retirement. (b) Resignation. (c) Death.	Member.	Nemarks.
Albany Do	East North	25–11–36 do.	Nesbitt Gibson	Thomas Henry Charles Herbert	Grocer Garage proprietor	(a) (a)	Nesbitt, T. H Gibson, C. H	Unopposed do.
Do Do	West	do. do.	Franklin *Hanrahan	George Samuel Henry John Chad-	Builder Medical	(a) (a)	Franklin, G. S. McKeown, J. W.	do.
Do	•••	do.	†Leask	wick Harry William	practitioner Accountant and auditor	(a)	Leask, H. W	Unopposed.
Do	West	21-12-36	McKeown	James Woodburn	Retired civil servant	(b)	Hanrahan, H. J. C.	Extraordin- ary Election
Do	North	10-12-36	Ноте	Arthur Robinson	Medical practitioner	(b)	Richardson, T. E.	Extraordin- ary Election
Boulder		25-11-36	Butler	Joseph Patrick	Retired butcher	(a)	Best, W. W.	
Do Do	•••	do. do.	Claridge McMahon	Francis Edward Edward	Clerk Electrician	(a) (a)	McMahon, E. Tanner, W. A.	
Do	•…	do.	Richards	William Arthur Giles	Taxi pro- prietor	(a)	Wilson, R. B.	
Do	•••	do.	*Coath	Walter Forrester	Wood mer- chant	(a)	Coath, W. F	Unopposed.
Do		do.	†Richards	John Thomas Griffith	Accountant	(a)	Richards, J. T. G.	do.
Bunbury Do	North	do.	Honey Withers	Lionel Richard Frederick James	Manager Politician	(a)	Honey, L. R Withers, F. J	do. do.
Do Do	Central South	do.	Withers Prosser	Frederick Charles	Manager	(a) (a)	Prosser, F. C.	ao.
Do		do.	*Verschuer	John James Peter	Agent	(a)	Verschuer, J. J. P.	Unopposed.
Do		do.	†Anderson	Hartley McLaren	Accountant	(a)	Anderson, H. M.	77
Busselton Do	West East	18-11-36 do.	Falkingham	Robert Charles Alfred	Contractor Retired	(a) (a)	Andrews, C. B. Fildes, C. A. G	Unopposed.
T.	110000			George		, ,		
Do Do	•••	do. do.	*Andrews †Bovell	Charles Beaumont Alexander Robert	Storekeeper Agent	(a)	Falkingham, R. Bovell, A. R	do. do.
Carnarvon		25-11-36	Shalleross	Victor	Manager	(a) (a)	Bailey, F. M	do.
Do		do.	Bailey	Frank Middleton	do	(a)	Thornett, F	do.
Do		do.	*Hammond	Cecil Henry	Engineer	(a)	Hammond, C. H.	do.
Do Do	•••	do.	†Cumming †Pritchard	Erie Raymond	Agent Clerk	(a)	Young, P.	
Do Claremont	North	do. do.	†Pritehard   Frank	Raymond Cyril Augustus	Clerk Builder	(a) (a)	Horton, St. J. A. Yeates, G. F.	
Do	North South	do.	Crooks	Albert William	Public ac- countant	(a) (a)	Crooks, AW	Unopposed.
Do	East	do.	Clarkson	Matthew Worsley	Commission agent	(a)	Foreman, H. J.	
Do		do.	*Mengler	Gustave	Company director	(a)	Mengler, G	Unopposed.
Do	•••	do.	†Durrant	Sidney Frank	Accountant and auditor	(a)	Durrant, S. F	do.
Collie		do.	Cullen	Neville de Barron	Solicitor	(a)	Gray, D.	
Do	•••	do.	Chatfield	Horace Richard	Manager	(a)	Froude, H. W.	
Do	•••	do.	James	Daniel Joseph	Railway em- ployee	(a)	Morrison, J. S.	
Do		do.	*Rowland	James Alfred	Jeweller	(a)	Rowland, J. A	Unopposed.
Do	~,	do.	†Fiebig	Oscar	Secretary	(a)	Fiebig, O.	
Cottesloe	Central	do.	White	Arthur	Bus pro- prietor	(a)	Sherwood, E. F.	
Do	North	do.	Urquhart	Frederick Malcolm	Civil servant	(a)	Urquhart, F. M.	
Do	East	do.	Birkbeck	George William	Dairyman	(a)	Birkbeck, G. W.	Unopposed.
Do	South	do.	Neuman	Harold Percy John	Manager	(a)	Neuman, H. P	do.
Do	•••	do.	*Black	John	Company director	(a)	Black, J	do.
Do East Fre-	 West	do. 18-11-36	†Houghton Gray	Frederick Benjamin Edmund Harry		(a) (a)	Houghton, F. B. Gray, E. H	do. do.
mantle			Terr	3379374 377			***	,
Do Do	Central East	do. do.	Kitson Gustafson	William Henry John Ernest	do School teacher	(a) (a)	Kitson, W. H Gustafson, J. E.	do. do.
Do	North	do.	Diamond	Edward	Agent	(a)	Diamond, E	do.
Do		do.	*Locke	Herbert John	Retired	(a)	Locke, H. J	$\mathbf{d}\mathbf{o}$ .
Do		do.	†Robinson	Walter Barnett	Accountant	(a)	Robinson, W. B.	do.
City of Fre- mantle	City	25-11-36	Evans	Ernest Redmond	Caterer	(a)	Evans, E. R	do.
mantle Do	do	15-12-36	Samson	Frederick William	Surveyor	(c)	Rennie, R	Extroardin-
				N	and agent		·	ary Election
Do, Do	North	25-11-36	Solomon	Maurice Elias	Solicitor	(a)	Solomon, M. E	Unopposed.
Do	Central	do.	Stevens	James Herbert Arthur	Agent School	(a) (a)	Stevens, J Swinbourn, H. A.	do.
Do	South	do.	Swinbourn	Herbert Artbur				do.

# THE MUNICIPAL CORPORATIONS ACT, 1906—continued.

# Municipal Elections—continued.

Municipa		Ward.	Date of	Memb	er Elected.	Occupation	How vacancy occurred:	Name of Previous	Remarks.
Council.		waru.	Election.	Surname,	Christian Name.	Occupation.	(a) Retirement. (b) Resignation. (c) Death.	Member.	Kemarks.
City of I	Fre-	***	25-11-36	*Gibson	Frank Ernest	Chemist	(a)	Gibson, F. E	Unopposed.
Geraldton		West do	do. do. 21–12–36	†Inverarity Edwards Taylor	Mervyn William Painter Alfred Robert	Auditor Auctioneer Railway em- ployee	(a) (a) (b)	Newman, E. Edwards, W. P. Carson, R	Extraordin- ary Election
		Central East	25-11-36 do.	Shepheard Harrop	Leonard Wisely William Edmund Dodgshan	Publican Retired	(a) (a)	Foster, H. J. Copley, P. H.	ary Encouon
Do. Do.		•••	$egin{array}{c}  ext{do.} \  ext{do.} \end{array}$	*Carson †Campbell	Richard Wallace Ross	Agent	(a) (a)	Lester, G Campbell, W. R.	Unopposed. do.
Guildford Do.			$ m do. \ do.$	Longson Macaulay	Leslie Charles George Cunning-	Printer Manager	(a) (a)	Longson, L. C. Macaulay, G. C.	
Do.			do.	Smith	ham Stewart Cowley Russell	Engineer	(a)	Smith, S. C. R.	
Do. Do.		•••	do. do.	*Crowther	Robert Calder Harold Arthur	do Agent	(a) (a)	Crowther, R. C Devenish. H. A.	Unopposed. do.
Kalgoorlie		•••	do.	Bennit	Leslie George	Publican	(a)	Bennit, L. G.	40.
Ďо.	•••	•••	do.	Moore	Richard G	Blacksmith	(a)	Wall, A. C.	
Do		***	do.	Bailey	John	Grocer	(a)	Bailey, J.	
$\mathbf{p}_{o}$ .	•••	*** .	do.	Hehir	John Power	do,	(a)	Hehir, J. P.	
<b>D</b> o.	•••	• • •	do.	*Brimage	Ernest Elisha	Forwarding agent	(a)	Brimage, E. E	Unopposed.
Do. Midland Ju tion	nc-	West	do. do.	†Fleming Stephens	Ernest Reginald Hubert Bertram	Accountant Secretary	(a) (a)	Fleming, E. R Horner, F.	do.
Do. Do.	:	North East	do. do.	Kennedy Jones	George Alexander William Joseph Cornelius	Clerk Storeman	(a) (a)	Kennedy, G. A Jones, J. C	Unopposed. do.
Do.		•••	do.	*Tuohy	Francis William	Engineer	(a)	Tuohy, F. W	do.
Do.		•••	do.	Vercoe	Leonard Moss	Accountant	(a)	Vercoe, L. M.	do.
Narrogin		•••	do.	Farr	John Elliott	Agent	(a)	Farr, J. E.	
$\mathbf{D_0}$ .		•••	do.	Marsh	Hugh	Contractor	(a)	Marsh, II.	
$\mathbf{Do.}$		•••	do.	Wilson	George Edward	Landholder	(a)	Dowsett, J. H.	
Do.		•••	do.	*Myers	John Patterson	Garage pro- prietor	(a)	James, J. J.	,
Do. Northam		 East	do. do.	†Hack Jellings	Bedford Colin Hope Edward Ernest		(a) (a)	Hack, B. C. H Jellings, E. E.	Unopposed.
Do.		Central	do.	France	Harold Ernest	Jeweller	(a)	France, H. E	Unopposed.
Do.		West	do.	Sizer	John Thomas	Engine- driver	(a)	Pittaway, E. G.	
Do.		•••	do.	*Colebatch	Hal Clarence Saunders	Journalist	(a)	Northey, W. J. O.	Unopposed.
Do.	•••	***	do.	†Colless	John Frederick Joseph	Accountant	(a)	Colless, J. F. J	do.
mantle	re-	West	do.	Pearse	Alfred George	Manager	(a)	Pears , A. G	do.
Do. Do.		North East	do. do.	Dedman Williams	Gordon Frederick Robert Alfhouse	Butcher Retired postmaster	(a)	Dedman, F. G Hawson, H. J,	. do. do.
Do.		•••	do.	*Turton	Arthur	Agent	(a)	Turton, A	do.
Do. City of Pe	rth	Central	do. do.	†Engeler Raphael	Douglas Maddock	Accountant Merchant	(a) (a)	Engeler, D. M. Rapbael, A.	
Do.		(No. 1) North (No. 2)	do.	Wright	Frederick William Maynard	Company director	(a)	Wright, F. W. M.	Uпоррозе I.
Do.		South (No. 3)	do.	Howling	Hugh Oswald	Chemist	(a)	Howling, H. O	do.
Do.		East (No. 4)	do.	Jenkinson	George Charles Eudey	Contractor	(a)	Jenkinson, G. C. E.	
Do.		West (No. 5)	do.	Beadle	William Henry Darlington	Newsagent	(a)	Beadle, W. H. D.	Unopposal.
Do. '	***	North Perth (No. 6)	do.	Graham	Edward Henry Alfred	Builder and contractor	(a)	Menzies, P.	
Do,		Leederville (No. 7)	do.	Henderson	Hugh Murray	Builder	(a)	Henderson, H. M.	Unopposed.
Do.		Victoria Park (No. 8)	l	Raphael	Howard Stirling	M.L.A	(a)	Ruphael, H. S.	do.
Ъо.	•••	•••	do.	‡Poynton	Joseph James	Company manager	(a)	Poynton, J. J	d).
Do.	•••	***	do.	†Evans	Clive Henry	Chartered accountant	(a)	Evans, C. H	do.
Subiaco		East	25-11-36	Maley	Henry Kennedy	Retired	(a)	Maley, H. K	do.
Do.	•••	North	do.	Swarbrick	James	Manager	(a)	Hodsdon, W.	
Do. Do.		Central South	do. do.	Boas Hatfield	Lionel Tobias Robert Frederick	Secretary	(a <sub>i</sub> )	Boas, L. T. Daniel, J. E.	
Do.		South	do.	*Richardson	Walter	Manager Retired	(a) (a)	Damel, J. 15. Downe, H. L	Unoppass I.
Do.		***	do.	†Bathgate	John Pender	Accountant	(a)	Bathgate, J. P.	Ourabb 1923.1.
			1	1, 8	1	and auditor			

#### THE MUNICIPAL CORPORATIONS ACT, 1906-continued.

#### Municipal Elections—continued.

Munici	pal			Date of	Member Elected.			How vacancy occurred:	Name of Previous	T)
Counc		Ward	l. ·	Election.	Surname.	Christian Name.	Occupation.	<ul><li>(a) Retirement.</li><li>(b) Resignation.</li><li>(c) Death.</li></ul>	Member.	Remarks.
Wagin				18-11-36	Anderson	Henry	Farmer	(a)	Anderson, H	:Unopposed.
Ъо.				do.	Finch	Frederick William Stewart	Dentist	(a)	Finch, F. W. S	do.
Do.				do.	†Gladstone	Rupert	Accountant	(a)	Gladstone, R	do.
Do.				9-12-36	Ainsworth	Harrison Claude	Manager	(a)	Ainsworth, H. C.	do.
Do.				do.	*Gladstones	Harold	Surveyor	(a)	Gladstones, H	do.
York		South	•••	25-11-36	Veryard	Vernon Callcott	Baker and storekeeper	(b)	Baseden, J	Extroardin- ary Election
Do.		do.	• • •	do.	Hardwick	Sydney Edward Earle	Saddler	(a)	Hardwick, S. E. E.	Unopposed.
Do.		North		do.	Windsor	Norman Frederick	Hotel-keeper	(a)	Windsor, N. F.	do.
Do.		East	• • •	do.	Marwick	Sylvester Joseph	Farmer	(a)	Foreman, C.	
Do.				do.	*Thorn	Albert	Agent	(a)	Thorn, A	Unopposed.
Dσ.				do.	†Pemberton	Roy Max	Accountant	(a)	Pemberton, R. M.	do.

\* Mayor.

† Auditor.

C. A. MUNT, Under Secretary for Public Works.

#### THE MUNICIPAL CORPORATIONS ACT, 1906.

City of Perth-By-law No. 9.

# Parks and Reserves.

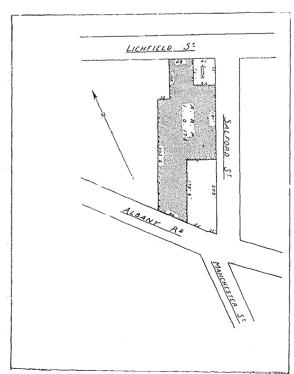
P.W. 174/33.

- A By-law of the Municipality of the City of Perth, made under Section 179 of "The Municipal Corporations Act, 1906," and Numbered 9, for the Regulation and Control of Park Lands and Public Reserves.
- IN pursuance of the powers conferred by the said Act, the Lord Mayor and Councillors of the City of Perth order that By-law No. 9 be repealed and the following substituted in lieu thereof:—
- 1. No person shall damage or interfere with any tree, shrub, bird, fish, fence, building, seat, waterpipe, hose or fitting, treeguard, soil, or other property in any park or public reserve.
- 2. No person shall climb or be upon any tree, shrub, treeguard, wall, or fence, or upon the roof of any building in any park or public reserve.
- 3. No person shall tether any animal to any tree, shrub, treeguard, wall, or fence in any park or public reserve.
- 4. No person shall throw stones or other missiles in any park or public reserve, or leave therein any bottle, orange peel, banana skins, paper, cast-off clothing, or any refuse or litter.
- 5. Any person found in a state of intoxication, or behaving in a disorderly manner, or using indecent, profane, or insulting language, or creating or taking part in any disturbance, or making harangues whereby a crowd is collected, or committing any act of indecency in any park or public reserve, shall be liable to be forthwith removed by any officer or servant of the Council, or by any constable, and shall be guilty of an offence against this By-law.
- 6. No person shall cause, allow, or suffer any horse or cattle to be or to depasture upon any park or public reserve without first having obtained a license from the Council so to do.
- 7. No person, unless authorised in that behalf by the Council, shall lead, ride, or drive any horse, cattle, bicycle, tricycle, or vehicle upon or over any portion of any park or public reserve, except upon a carriage-way.
- 8. No person, unless authorised in that behalf by the Council, shall leave any vehicle, whether in charge of any person or not, stationary upon any park or public reserve, except upon a carriage-way.

- 9. No person shall, unless authorised by the Council in that behalf, interfere with or remove any plant or flower, or enter or walk upon any bed or border or plot of ground set apart for garden or plantation purposes in any park or public reserve.
- 10. No person shall hawk or offer for sale in any park or public reserve, any goods or articles of any description, without having previously obtained written permission from the Town Clerk.
- 11. No person shall light any fire within any park or public reserve, without permission from the Town Clerk.
- 12. No person shall deface or write upon, or post, stick, stamp, stencil, paint, or otherwise affix, or cause to be posted, stuck, stamped, stencilled, painted, or otherwise affixed, any placard, handbill, notice, advertisement, writing or picture whatsoever upon any tree, building, fence post, gate, wall, flagging or path in or around any park or public reserve, without the written consent of the Council first obtained.
- 13. No person shall carry firearms through any park, or public reserve, or shoot, snare, or destroy any bird or animal therein.
- 14. No person shall use any spring gun or catapult in any park or public reserve.
- 15. No person shall bathe in any park or public reserve.
- 16. No person shall in any park or public reserve wilfully obstruct, disturb, interrupt, or annoy any other person in the proper use thereof, or wilfully obstruct in the execution of his duty, or insult, or neglect to obey the lawful directions of any caretaker, ranger, or other servant of the Council.
- 17. No person shall spit or expectorate on the paths or seats or any structure or erection within any park or public reserve.
- 18. No person shall gamble or play pitch and toss, or any other game of chance, in any park or public reserve.
- 19. No person shall bring, carry or take into any park or public reserve any fermented or spirituous liquors, nor shall any person consume or drink sametherein, nor shall be found therein having any fermented or spirituous linquors in his possession or under his control.
- 20. No person shall camp, lodge, or tarry over night in any park or public reserve, or frequent the same for the purpose of camping, lodging, or tarrying over night therein.

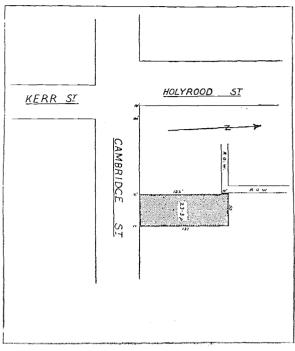
- 21. No person or organised club shall practise or play at any game on any park or public reserve without having first obtained a written permit from the Council so to do.
- 22. No person or organised club having obtained any such permit as aforesaid shall practise or play at any such game, except at such times and upon such portions of the parks or public reserves as shall be specified in such permit.
- 23. It shall be lawful for any officer or servant of the Council or any constable to remove from any park or public reserve any child under the age of ten years, not being under the control of some competent person.
- $24.\,$  No person shall train or exercise any horse or dog within any park or public reserve.
- 25. No person shall suffer or allow any dog to enter or remain in any part of any park or public reserve laid out as gardens.
- 26. No person shall erect or place within any park or public reserve any tent, stall, platform, or table for public amusement or for any performance, whether for gain or otherwise, without the consent of the Town Clerk being first had and obtained.
- 27. No person shall commit a nuisance on or in any part of any pavilion, dressing room, or other building creeted on any part of any park or public reserve.
- 28. No person shall fly any kite or balloon on any park or public reserve.
- 29. All those parts of the parks and public reserves delineated and described in the plans in the Schedule hereto are set apart for the purpose of children's playgrounds. All such playgrounds shall be reserved for the use of children under the age of thirteen years.
- 30. No adult and no child over the age of thirteen years shall enter or remain on any such playground: provided that mothers and female attendants in charge of children under the age of thirteen years shall be allowed to accompany such children into any such playground, and to remain thereon with them.
- 31. It shall be lawful for any officer or servant of the Council, or any constable, to remove from such playground any person or child who is not entitled under this By-law to the use thereof.
- 32. Every person offending against any of the provisions of this By-law shall be liable for every such offence to a penalty of not exceeding £20.

The Schedule.

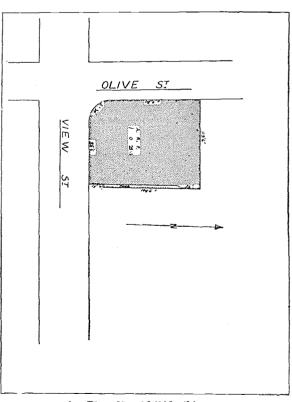


1. Plan No. 36/131.

The Schedule-continued.

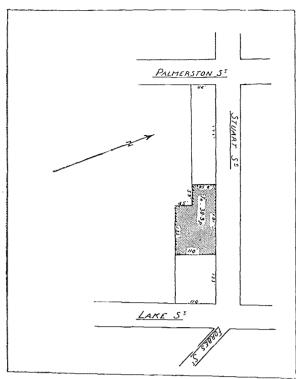


2. Plan No. 36/131 (a).

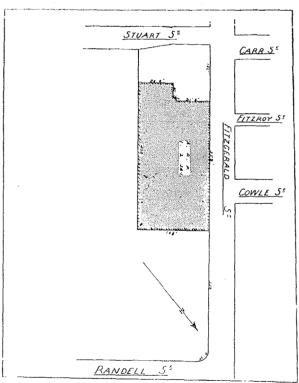


3. Plan No. 36/131 (b).

The Schedule-continued.



4. Plan No. 36/131 (e).



Plan No. 36/131 (d).

Passed by the Council of The City of Perth at the ordinary meeting held on the 9th day of November, 1936.

J. J. POYNTON, Lord Mayor.

WM. E. BOLD, Town Clerk.

Recommended-

(Sgd.) H. MILLINGTON, Minister Controlling Local Government.

Approved by His Excellency the Lieutenant-Governor in Executive Council this 23rd day of December, 1936.

> (Sgd.) L. E. SHAPCOTT, Clerk of the Council.

#### LOST CASH ORDERS.

Agricultural Bank, Perth, 4th January, 1937.

THE undermentioned Cash Orders drawn by the Agricultural Bank have been reported lost and payment has been stopped; it is proposed to issue fresh Cash Orders in lieu thereof :-

C.O. No. 63696 (Commonwealth Drought Relief); Amount £6; L. J. Meiklejohn; Kununoppin; 7/10/36;

C.O. No. 50842 (C.W.G.R. 2/1936); Amount £13 2s. 6d.; H. R. McLarty; Geraldton; 28/9/36;

C.O. No. 50685 (C.W.G.R. 2/1936); A 10s.; W. W. Willans; Geraldton; 6/7/36; Amount £22

C.O. No. 64200; Value £4 10s.; Alfio Torrisi; Perth; 26/10/36.

> C. ABEY. General Manager.

Department of Agriculture, Perth, 31st December, 1936.

IT is hereby notified, for public information, that His Excellency the Lieutenant-Governor in Executive Council has been pleased to appoint, under "The Metropolitan Milk Act, 1932-36," T. H. Wilson as Chairman, and T. G. Davies and F. E. Gibson as Consumers' representatives to the Metropolitan Milk Board for the two years ending 31st December, 1938.

> (Sgd.) F. J. S. WISE, Minister for Agriculture.

#### THE FEEDING STUFFS ACT, 1928-1933.

Department of Agriculture, Perth, 5th January, 1937.

NOTICE is hereby given that, in accordance with Section 22 of "The Feeding Stuffs Act, 1928-1933," His Excellency the Lieutenant-Governor in Council has been pleased to amend the Regulations made under and for the purposes of the said Act and published in the Gov-ernment Gazette on the 19th day of July, 1929, by re-voking Regulation 3 of the said Regulations and making in lieu thereof a new Regulation, as follows:-

3. The following fees are prescribed under Section 11 of the said Act:—

ent

For the determination of iodine £3 For the determination of any other constitu-15/-

. . . . The fee for a complete analysis, exclusive of iodine, not to exceed 83

One-third of the above fees to be payable by any bona fide farmer or grazier.

> (Sgd.) GEO. L. SUTTON, Director of Agriculture.

.. ..

Approved by His Excellency the Lieutenant-Governor in Executive Council this 31st day of December, 1936.

(Sgd.) L. E. SHAPCOTT, Clerk of the Council.

### THE METROPOLITAN MILK ACT, 1932-1936.

Election of Dairymen's Representatives.

IT is hereby notified, for public information, that at the Election of Representatives of Dairymen on the Metropolitan Milk Board held on the 29th day of December, 1936, Messrs. Arthur Groves and Charles Rupert Opitz were the successful candidates.

> H. MORLEY, Returning Officer

#### WESTERN AUSTRALIAN GOVERNMENT TENDER BOARD.

Tenders for Butter.

TENDERS close with the Secretary, Tender Board (himself), at 11.15 a.m. every Saturday, for the Supply and Delivery of Butter to Government Institutions and Hospitals during the ensuing week.

Forms of Tender and full particulars are available at the Tender Board Office, Murray street, Perth.

By Order of the Board,

M. J. CALANCHINI, Chairman W.A. Government Tender Board.

# WESTERN AUSTRALIAN GOVERNMENT TENDER BOARD.

# Tenders for Government Supplies.

Date of Advertising.	Schedule No.	Supplies required,	Date of Closing.	
1936. Nov. 19	452a, 1936	Hydraulic or Pneumatic Sewage Lift in duplicate, complete with Ejector	1937.	
Dec. 24	497a, 1936	Cylinders and all accessories	Jan. 14 Jan. 14	
Jan. 7	1a, 1937	Milk for Government Institutions, etc., at Claremont, Fremantle and Perth, during a period of 12 months	Jan. 21	
Jan. 7 1936.	<b>4△</b> , 1937	Meat for Caves House, Yallingup, during a period of 6 months	Jan. 21	
Dec. 3 1937.	474A, 1936	Superheater Elements, 6 Sets	Jan. 28	
Jan. 7 1936.	Зд, 1937	Firewood for Station Creek Pumping Station, Leonora, 150 cords	Jan. 28	
Nov. 12	446a, 1936	Machinery for Midland Junction Workshops: Vertical Boring Mills, Boring and Drilling Machine, Grinding Machine, Lathes, Planing and Thicknessing Machine, etc., etc	Feb. 11	
1937.		For Sale by Tender.		
Jan. 7	2а, 1937	Cottage, Dairy, and Cow Shed, as they now stand on Peel Estate, Lot 834, where inspection can be made	Jan. 14	

Tenders addressed to the Chairman, Tender Board, Perth, will be received for the above-mentioned supplies until 2.15 p.m. on the date of closing.

Tenders must be properly indorsed on envelopes, otherwise they are liable to rejection.

Tender forms and full particulars may be obtained on application at the Tender Board Office, Murray Street, Perth.

No tender necessarily accepted.

Dated the 7th day of January, 1937.

M. J. CALANCHINI, Chairman W.A. Government Tender Board.

#### APPOINTMENTS

(under Section 5 of "Registration of Deaths and Marriages Amendment Act, 1907," and Section 2 of "The Registration of Births, Deaths, and Marriages Act Amendment Act, 1914").

Registrar General's Office, Perth, 30th December, 1936.

IT is hereby notified, for general information, that Mr. T. F. Jones has been appointed to act, temporarily, as District Registrar of Births, Deaths, and Marriages for the Sussex Registry District, to reside at Busselton, vice W. A. Duffield, transferred; appointment to date from 29th December, 1936.

Registrar General's Office, Perth, 31st December, 1936.

R.G. No. 97/33.
IT is hereby notified, for general information, that A. F. Anderson has been appointed to act, temporarily, as Assistant District Registrar of Births and Deaths for the Moora Registry District, to reside at Dalwallinu, during the absence on leave of S. J. Tully; appointment to date from 2nd January, 1937.

R.G. No. 71/34.

IT is hereby notified, for general information, that Constable Andrew Briden Melrose has been appointed to act, temporarily, as Assistant District Registrar of Births and Deaths for the Northam Registry District, to reside at Wyalkatchem, vice E. J. Pollett, transferred; appointment to date from 30th December, 1936.

R.G. 99/33.

IT is hereby notified, for general information, that Mr. A. O. Ferguson has been appointed to act, temporarily, as District Registrar of Births, Deaths, and Marriages for the Broome Registry District, to reside at Broome, during the absence on leave of Mr. E. S. Reynolds; appointment to date from 23rd December, 1936.

Registrar General's Office, Perth, 6th January, 1937.

R.G. No. 70/34.

IT is hereby notified, for general information, that Mr. Arthur Frappell has been appointed to act, temporarily, as District Registrar of Births, Deaths, and Marriages for the Swan Registry District, to reside at Midland Junction, vice L. J. Dullard, retired; appointment to date from 7th January, 1937.

R.G. 103/32.

IT is hereby notified, for general information, that Mr. S. C. Bruce has been appointed to act, temporarily, as District Registrar of Births, Deaths, and Marriages for the Plantagenet Registry District, to reside at Albany, vice Mr. Arthur Frappell, transferred; appointment to date from 4th January, 1937.

S. BENNETT, Registrar General, ERRATA AND AMENDMENTS TO THE REGULA-TIONS RELATING TO GOVERNMENT ASSAYS AND ANALYSES AS GAZETTED ON 24th DECEMBER, 1936.

SCHEDULE OF FEES: "Subsequent determination" should read "Subsequent determinations."

Under "Special Fees": "cost of the Department" should read "cost to the Department."

Under "Feeding Stuffs and licks," additional reduced fees should appear in brackets thus:-

Any one constituent 15/-(£1) (£1) Todine Complete analysis, exclusive of iodine £3

Under "Minerals and ores," add:-

Gold assay of umpire tailing sample from a State Battery ... 10/-

These Regulations come into force on the 1st January, 1937.

> S. W. MUNSIE, Minister for Mines.

#### THE MINING ACT, 1904.

Erratum-Tailings Licenses.

IN Government Gazette No. 66, 24th December, 1936, page 2095, the name of one of the licensees of Tailings License No. 364H should read "Ernest Cornwell Wes-ley" in lieu of "Ernest Cornwell."

> M. J. CALANCHINI, Under Secretary for Mines.

#### THE COMPANIES ACT, 1893.

Meekatharra Gold Mines, Limited.

NOTICE is hereby given that the Registered Office in Western Australia of the above Company has been changed to and is now situate at London House, 321 Murray street, Perth, and that Australian Mines Man-agement & Secretariate, Limited, is the duly appointed Attorney for the Company.

Dated this 24th day of December, 1936.

#### O'DEA & O'DEA,

Solicitors for the abovenamed Company.

O'Dea & O'Dea, Solicitors, Warwick House, St. George's terrace, Perth.

#### Western Australia.

THE COMPANIES ACT, 1893.

Gaumont British Dominions Film Distributors, Limited. NOTICE is hereby given that the Registered Office in Western Australia of Gaumont British Dominions Film Distributors, Limited, is situate at Furnival Chambers, 47 St. George's terrace, Perth.

Dated the 6th day of January, 1937.

#### STONE, JAMES, & CO.,

47 St. George's terrace, Perth, Solicitors and Attorneys for the abovenamed Company.

#### GOLDEN WEST MINING, NO LIABILITY.

Tenth Call due 13th January, 1937.

NOTICE is hereby given that a Call (the Tenth) of Threepence (3d.) per Share has been made on the Shares of the abovenamed Company (making the said Shares paid to 4s. 6d.), and is due and payable at the Registered Office of the Company, Airways House, St. George's terrace, Perth, on Wednesday, 13th January, 1937 1937.

By order of the Board,

W. E. ASPINALL,

Perth, 13th January, 1937.

Secretary.

LADY BOUNTIFUL DEVELOPMENT COY., N.L. (in Liquidation).

NOTICE is hereby given that, at an extraordinary general meeting of Shareholders of the abovenamed Company, held 30th December, 1936, the following special resolutions were carried unanimously:—

1. That the Company be voluntarily wound up and that the secretary, John Hamley, be appointed Liquidator for the purpose of such winding-up;
2. That the remuneration to the Liquidator be £10 to cover all expenses and services from the commencement of the voluntary winding-up;
2. That in given for the control of the control of the voluntary winding-up;

3. That in view of favourable arrangements having been made with preferential creditors of the Company, the amount realised on the assets (less liquidation expenses) be divided amongst all creditors proportionately to the amount due to each creditor.

> J. HAMLEY, Secretary and Liquidator.

#### THE COMPANIES ACT, 1893.

NOTICE is hereby given that, under the provisions of Section 67 of the abovenamed Act, the name of Emu Bus Company, Limited, duly incorporated on the Seventh day of January, 1926, has been changed to H. L. Downe,

Dated this 6th day of January, 1937.

[L.S.]

T. F. DAVIES. Registrar of Companies.

### IN THE MATTER OF THE COMPANIES ACT, 1893. (56 Vict., No. 8.)

NOTICE is hereby given that, under the provisions of Section 20 of the above Act, a Certificate of Incorporation, as a Limited Company, has this day been issued to Venetians, Limited.

Dated this 5th day of January, 1937.

T. F. DAVIES, Registrar of Companies.

Supreme Court Office, Perth, W.A.

IN THE MATTER OF THE COMPANIES ACT, 1893. (56 Viet., No. 8.)

NOTICE is hereby given that, under the provisions of Section 20 of the above Act, a Certificate of Incorporation, as a Limited Company, has this day been issued to Fruit Cases, Limited.

Dated this 4th day of January, 1937.

T. F. DAVIES, Registrar of Companies.

Supreme Court Office, Perth, W.A.

### IN THE MATTER OF THE COMPANIES ACT, 1893. (56 Viet., No. 8.)

NOTICE is hereby given that, under the provisions of Section 20 of the above Act, a Certificate of Incorporation, as a Limited Company, has this day been issued to Claremont Speedways (1936), Limited.

Dated this 30th day of December, 1936.

G. J. BOYLSON, Acting Registrar of Companies.

Supreme Court Office, Perth, W.A.

NOTICE is hereby given that the Partnership hereto-fore subsisting between Paddy Metaxis and Arthur Litis, trading as "Metaxis and Litis," as Greengrocers, Fruiterers, and Confectioners, at 487 Albany road, Vic-toria Park, has been dissolved by mutual consent as from the 29th December, 1936. The said Paddy Metaxis has retired from the said business, which will in future be carried on at the above address by the said Arthur

Dated this 30th day of December, 1936.

PADDY METAXIS. ARTHUR LITIS.

Nicholson & Nicholson, Surrey Chambers, St. George's terrace, Perth, Solicitors for the Partners.

ESTATES placed under the charge of the Curator of Intestate Estates for management during the month of December, 1936:-

-		-	Supposed	Date of	Estimated	Value of—	Date of
No.	Name of Deceased.	Residence.	Nationality.	Order.	Personalty.	Realty.	Death.
288/36 299/36	Quigley, James Joseph Winter, Frederick Wil-	Dwyer street, Boulder formerly of Kalgoorlie,	British do	2-12-36	£ s. d. 2 16 7 2 11 2	£ s. d.	14-5-36 7-10-36
311/36	liam Hicks, Thomas Truran	but late of Claremont formerly of Kalgoorlie, but late of Claremont	do	,,,	26 9 3	,,	26-10-36
$\frac{312/36}{192/36}$	Howley, Patrick McNamara, Daniel	Kulin formerly of 193 Dugan street, Kalgoorlie, but late of 70 Bourke	do do	7-12-36	18 0 0 Nil	300 "0 0	20-10-36 7-9-35
273/36	Keith, George James	street, Kalgoorlie 5 Hyde street, North Perth	do	,,	1 14 5	Nil	2-8-36
307/36	Cronin, James	formerly of Murchison, but late of Wooroloo	do	99	4 5 0	**	23-10-36
329/36	Haskins, John William Albert	formerly of Meeka- tharra, but late of Claremont	do	25	1 12 4	"	7-11-36
341/36	Anderson, James	28 North parade, Torrensville, in the State of South Aus-	đo <b></b>	"	Nil	75 0 0	17–8–35
289/36	Hogan, Thomas	tralia 50 Ellen street, Fremantle	do	17-12-36	34 6 10	Nil	23-8-36
338/36	Harris, John	6 Baker street, Beaconsfield	do	,,	<b>30</b> 0 0	,,	16-11-36
94/36	McFarling, Frederick William	No. 2 State Mill, Dwellingup	do	21-12-36	1 6 6	,,	15-3-36
98/36	Greer, Thomas Henry	217 Stirling street, Perth	do	,,	1 3 6	"	1-4-36
$\frac{107/36}{112/36}$	Morin, Mattee Poland, Thomas	31 York street, Boulder Denham, Shark Bay	Austrian Quarter-caste aborigine	"	23 10 2 31 17 10	"	1-3-36 22-4-36
114/36	Ferguson, John	80 George street, West Perth	British	"	2 4 0	<b>,</b> ,	2-5-36
350/36	Palmer, Arthur	formerly of Nannine, but late of Claremont	do	,,	6 8 10	**	3-11-36
331/36	Kirkpatrick, Andrew	formerly of 53 Caversham street, East Perth, but late of 245 James street, Perth	do	22	99 0 0	22	25-10-36
332/36	Kearsley, Joseph William		do	,,	48 1 4	"	23-10-36
337/36 $370/36$ $108/36$	Coombs, Andrew Conway, Patrick Michael Banks, Isabella	Broad Arrow Nullagine	do do do	22-12-36 30-12-36	20 13 6 2,849 15 7 3 5 0	10 0 0	3-11-36 24-11-36 20-4-36
$\frac{185/36}{351/36}$	Bailey, Alfred Henry Erickson, Algot	Worsley formerly of Broomehill, but late of Claremont	do Swedish	"	$\begin{array}{c ccccccccccccccccccccccccccccccccccc$	$\begin{array}{c cccc} 250 & 0 & 0 \\ Nil & \end{array}$	17-7-36 20-11-36
352/36	Radich, Nikola	13 Outram street, Boulder	Jugo-Slav	,,	10 2 8	,,	13-11-36
363/36 369/36	Gheelan, James Sheron, James	Coolgardie Blackwood, Green- bushes	British do	"	3 0 0 200 0 0	75 0 0	30-11-36 28-11-36

Dated this 7th day of January, 1937.

J. H. GLYNN, Curator of Intestate Estates.

WE, Sidney Joseph Rowles and Sydney Joseph Bignell, formerly trading as "Rowles and Bignell Car Sales," Used Car Dealers, 11 Milligan street, Perth, give notice that on the 1st day of November, 1936, we dissolved Partnership by mutual consent, the said Sidney Joseph Rowles will continue to carry on business in the same premises, 11 Milligan street, Perth, and will trade as "Sid Rowles Car Sales"; the said Sydney Joseph Bignell having opened a new business trading as "Sydney Bignell Motors," at premises 981 Hay street, Perth. The said Sidney Joseph Rowles will act as Receiver for "Rowles and Bignell Car Sales," will receive all moneys due to, and discharge all liabilities for the firm of "Rowles and Bignell Car Sales."

Dated at Perth this 5th day of January, 1937.

(Sgd.) S. J. ROWLES.

Witness: E. A. George.

(Sgd.) S. J. BIGNELL.

Witness: E. A. George.

IN THE SUPREME COURT OF WESTERN AUSTRALIA—PROBATE JURISDICTION.

In the matter of the Will of Emily Dorrington, late of Northam, in the State of Western Australia, Widow, deceased.

NOTICE is hereby given that all persons having claims against the Estate of Emily Dorrington, late of Northam, in the State of Western Australia, Widow, deceased, are requested to send particulars of the same in writing to the Executor of the Will of the said deceased, care of Pearson Lyon & Co., Solicitors, Northam, on or before the 8th day of February, 1937, after which date the said Executor will proceed to distribute the assets of the said deceased amongst the persons entitled thereto, having regard only to the claims of which the said Executor shall then have had notice.

Dated the 4th day of January, 1937.

PEARSON LYON & CO., Solicitors for the Executor, 129 Fitzgerald street, Northam.

# IN THE SUPREME COURT OF WESTERN AUSTRALIA—PROBATE JURISDICTION.

In the matter of the Will of Charles Snell, late of Nangeenan, in the State of Western Australia, Farmer, deceased.

NOTICE is hereby given that all creditors and other persons having claims or demands against the Estate of the abovenamed Charles Snell, deceased, are required to send particulars thereof in writing to the Executors, The West Australian Trustee, Executor, and Agency Company, Limited, and Albert John Charles Snell, care of the said Company, at 135 St. George's terrace, Perth, on or before the 8th day of February, 1937, after which date the Executors will proceed to distribute the assets of the deceased among the persons entitled thereto, having regard only to the claims which they shall then have notice

Dated the 4th day of January, 1937.

#### STONE, JAMES, & CO.,

Agents for John Lefroy, of Merredin, Solicitor for the Executors, the said The West Australian Trustee, Executor, and Agency Company, Limited, and Albert John Charles Snell.

# IN THE SUPREME COURT OF WESTERN AUSTRALIA—PROBATE JURISDICTION.

In the matter of the Will of John Sturges (in the said Will called and commonly known as "Jack Sturges"), late of "Riversdale," near Kojonup, in the State of Western Australia, Farm Manager, deceased.

NOTICE is hereby given that all creditors and other persons having any claim against the above Estate are hereby requested to send in particulars thereof in writing to the West Australian Trustee, Executor, and Agency Company, Limited, at No. 135 St. George's terrace, Perth, the Executor of the Will of John Sturges, deceased, on or before the 8th day of February, 1937; and, further, that at the expiration of the last-mentioned date the said Executor will proceed to distribute the assets of the said deceased amongst the persons entitled thereto, having regard only to the claims of which it shall then have had notice.

Dated this 5th day of January, 1937.

NICHOLSON & NICHOLSON,
Surrey Chambers, St. George's terrace, Perth,
Solicitors, Agents for A. D. Smith, of Katanning, Solicitor for the Executor.

#### NOTICE TO CREDITORS.

#### IN THE SUPREME COURT OF WESTERN AUSTRALIA, PROBATE JURISDICTION.

NOTICE is hereby given that all persons having claims against the Estates of the undermentioned deceased persons (orders to collect and administer whose Estates were granted to me by the said Court under "The Curator of Intestate Estates Act, 1918") are hereby required to send particulars of such claims to me on or before the 8th day of February, 1937, after which date I will proceed to distribute the assets of the said deceased persons among those entitled thereto, having regard only to those claims of which I shall then have had notice.

Dated at Perth the 7th day of January, 1937.

J. H. GLYNN, Curator of Intestate Estates.

Name.				Date of Death.	Date of Order.	Address.	Occupation.
Banks, Isabella				20-4-36	30-12-36	formerly of Cue, but late of	Spinster.
Bailey, Alfred Henry Erickson, Algot		•••	•	17-7-36 20-11-36	"	Worsley formerly of Broomehill, but	Pensioner. Labourer
Radich, Nikola Gheelan, James	•••	•••	•••	13-11-36 30-11-36	"	13 Outram street, Boulder Coolgardie	Miner. Pensioner.

CONTENTS.		CONTENTS—continued.			
•	Page		Page		
Aborigines	1	Metropolitan Milk Act	20		
Administration Act	23-4	Metropolitan Water Supply, etc 2,	11-12		
Agricultural Bank	20	Mines Department	22		
Agriculture, Department of	20	Ministers of the Crown	3		
	3-5, 20-1	Municipalities	16-20		
Audit Act	3-4	Native Administration Act	1		
Bulk Handling Act—Regulations		Orders in Council	1-2		
Bush Fires	5-6	Partnerships dissolved	22-3		
Cash Orders lost	20	Police Department	5		
Cemeteries	5	Premier's Department	3		
Chief Secretary's Department	1, 4-5	Prisons Act	4.		
Child Welfare	4	Proclamations	1		
Companies	22	Public Library, Museum, and Art Gallery	3		
Crown Law Department	4:	Public Service Commissioner	4		
Curator of Intestate Estates	23-4	Public Works Department 2,	11-20		
Deceased Persons' Estates	23-4	Registrar General	21		
Farmers' Debts Adjustment Act-Stay Orders,		Registrar of Companies	22		
etc	3	Registration of Births, etc	21		
Feeding Stuffs Act—Regulations	20	Resumptions	12		
Forestry	2	Road Boards 11,	13-15		
Health Department	4	Tender Board	21		
Justices of the Peace	3	Tenders invited	11, 21		
Lands Department	1-2, 5-11	Treasury	3.4		
Local Courts	4.	Water Boards	13		
Marine Collectors licensed	5	Water Supply, etc., Department 2,	11-13		